### Welcome

### Fen Burdett Open House

**Artificial Turf Field and Track** 



### What is the Fen Burdett Project?

- In **2004**, the City prepared an inventory and assessment of potential fields that could be upgraded to artificial turf.
- In 2012, the City updated the 2004 assessment and Council directed staff to focus on Kinsmen Gravel, Kinsmen Grass and Fen Burdett Stadium.
- In May 2015, the community was invited to an Open House to review the Kinsmen and Fen Burdett options.
- In July 2015, City Council selected Fen Burdett Stadium as the site of a new artificial turf field.





FEN BURDETT FEBRUARY 2016

## Project Background

#### Mahon Park Site History

The park itself was named after Edward Mahon (pronounced Mann) who emigrated from England in 1888 along with his brother.

The Mahon's purchased land throughout the North Shore and formed the North Vancouver Land and Improvement Company. They sold the 40 acre site of the park to the City in 1910 and the park opened officially in 1914 with a dance pavilion and a track with a grandstand that seated 1,000 spectators.



Soon after opening, the park was utilized as a training ground in preparation for World War I by the 6th Field Company of Canadian Engineers branch of the Canadian military.

The 6th Field Company based here provided support during WWI, WWII and conflicts in Korea, The Balkans and Afghanistan.

The large original grandstand saw witness to countless sporting and community events.



In 1973, Prime Minister Pierre Trudeau presided over the opening kickoff of the provincial soccer finals here.


The stadium was named for Fen Burdett, who beginning in 1956 was a manager and sponsor of youth soccer and baseball clubs in North Vancouver. He was inducted into the BC Sports Hall of Fame in 1982.

Excerpt and images from: Chris Mizzoni.

"Throwback Thursday: Mahon Park, A Rich Past and Promising Future." Lower Lonsdale. LEDGE Media, 15 Oct. 2015. Web.



#### **Existing Conditions**























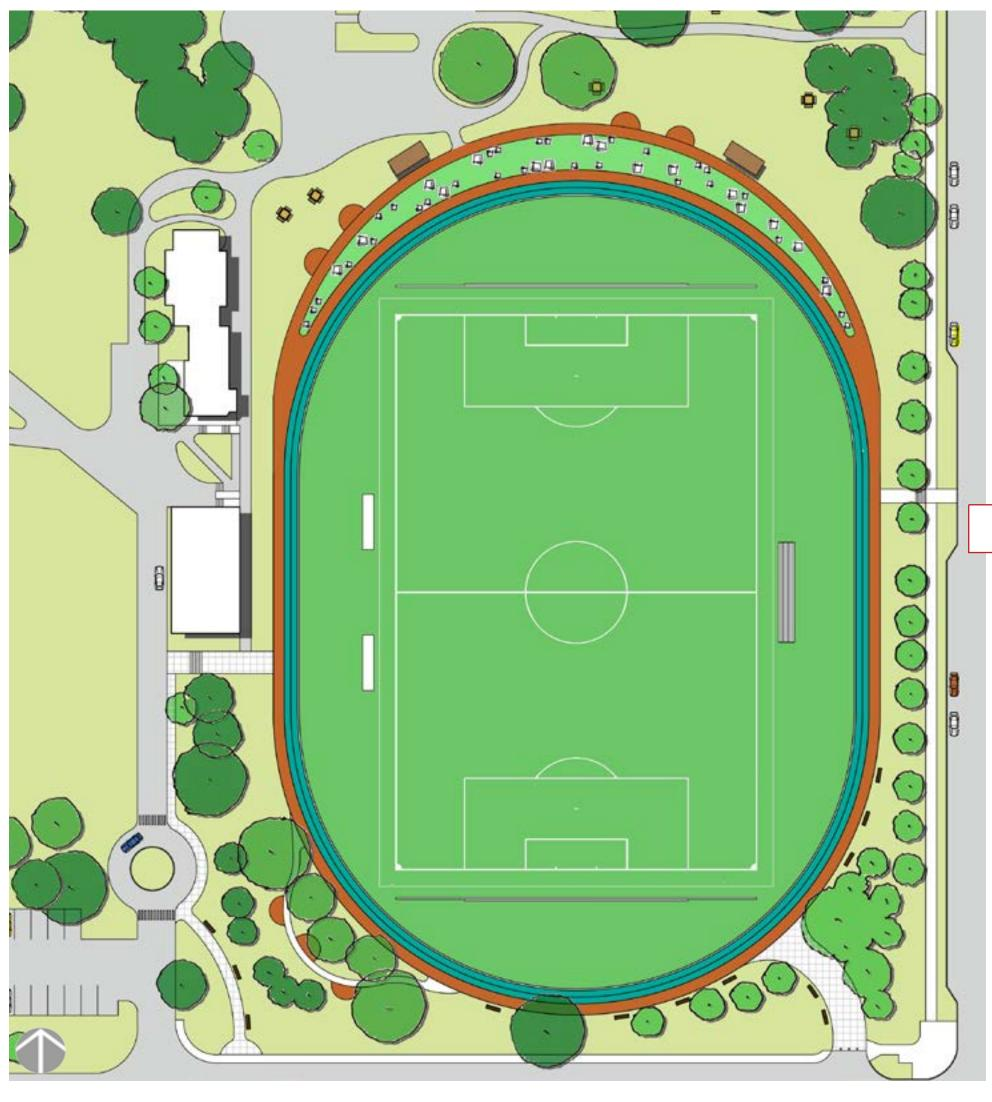


# Opportunities & Constraints Design Rationale





#### Previous Site Master Plan



#### Proposed Site Master Plan



#### **Design Evolution**

The key elements of the design evolution include;

- In order to keep project costs in check, the surplus turf areas along the sidelines have been reduced.
- The community track has been revised so the field is closer to the grandstand
- More passive use park space between the new field and Jones Ave.
- The new community track meanders, creating a more engaging and diverse experience for all park users
- The ATF practice areas are designed to encourage spontaneous community play
- The use of on-site material creates interesting landforms in the park
- Adult exercise equipment and seating areas integrate with both the active and passive areas in the park
- Connections are enhanced between the street and the parking lots to ensure efficient circulation
- Improving the connection between the existing playground and the active sports area

#### Design Factors

- Preserving Existing Trees –
   Mature trees limit the footprint of
   development, but also enhance the
   park experience.
- Unsuitable Soils Material must be removed prior to construction to prevent differential settlement.
- Accessibility Pedestrian routes to the new facilities are improved
- Parking Existing facilities upgraded to supply off street spaces
- Vehicle Congestion Measures to alleviate traffic congestion are needed for those periods where user groups overlap.
- Grading The new field will be sloped (north to south) as per the existing field
- Park Character Preserving the open character of the park requires limiting obstructions such as perimeter fencing
- A Sense of Arrival Attractive and welcoming elements identify the park entrances



FEN BURDETT FEBRUARY 2016 3

### Rendered Plan





#### SITE FEATURES

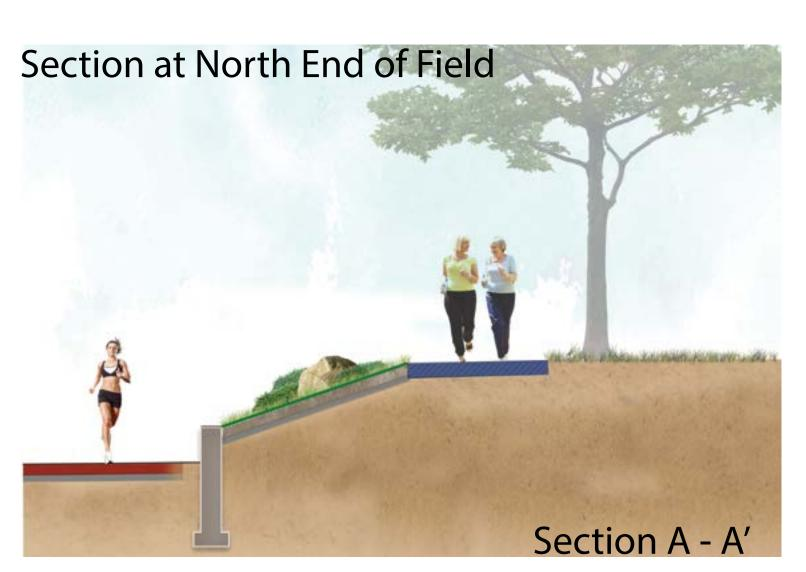
- 1.Multi-use Artificial Turf Field
- 2.Practice Areas Artificial Turf Field
- 3.Recreation Track Rubber Surface
- 4.Proposed Seat Wall + Slope (See section A-A')
- 5.New Park Access Path
- 6.Proposed Field Lighting
- 7.Enhanced Park Entrance + Maintenance Access
- 8.Potential Fitness Nodes
- 9. Overflow Gravel Parking Lot on Jones Ave. with 38 Stalls
- 10. Players' Shelters
- 11. Seat Wall Benches Spectator Area (See Section B-B')
- 12. Running Track (400 linear meters)
- 13. Refurbished Grandstand (Existing)
- 14. Existing Playground and Splash Pad
- 15. Existing Horseshoe Club
- 16. Existing Washroom and Changeroom
- 17. Pedestrian Pathway with Rubber Surfacing
- 18. Turn Around Circle with Drop-off Area
- 19. Wheel Chair Accessible Path
- 20. New Concrete Stairs
- 21. Green Necklace Greenway (Existing)
- 22. Enhanced Park Entrance
- 23. Shelter Structure
- 24. 6-Lane 100m Sprint Track



### Visualization & Cross Sections












FEN BURDETT FEBRUARY 2016 5

# Precedent Study

### Precedent / Material Palette

Recreational Tracks





Mixed Meadow / Grass





Slope Plantings



Historical Reference




Park Shelter





Terraced Slope







**Grass Slope** 




Gathering Spaces





**Boulder Retaining Wall** 





### Programming





















### **Options for Fitness Stations**

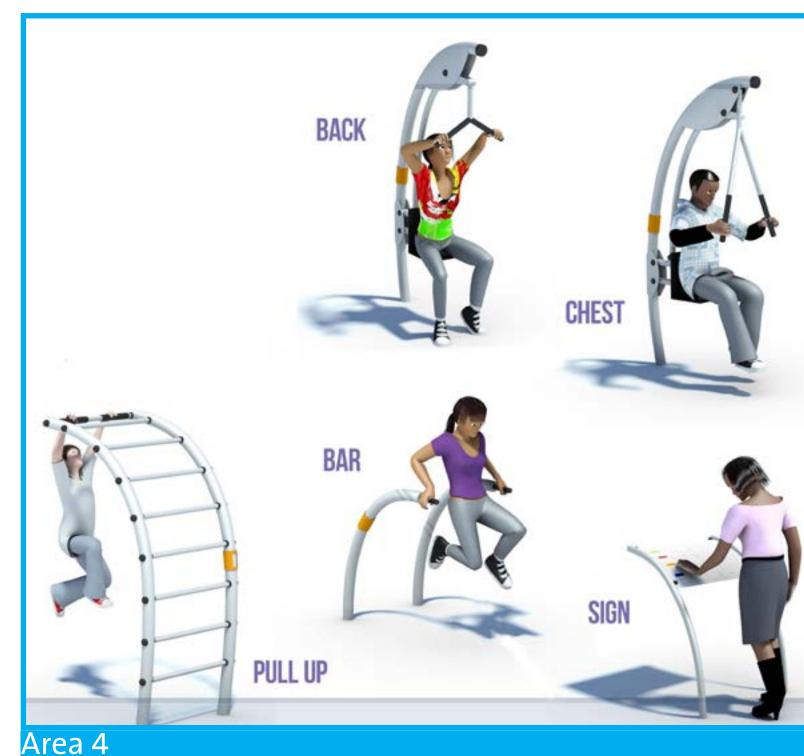




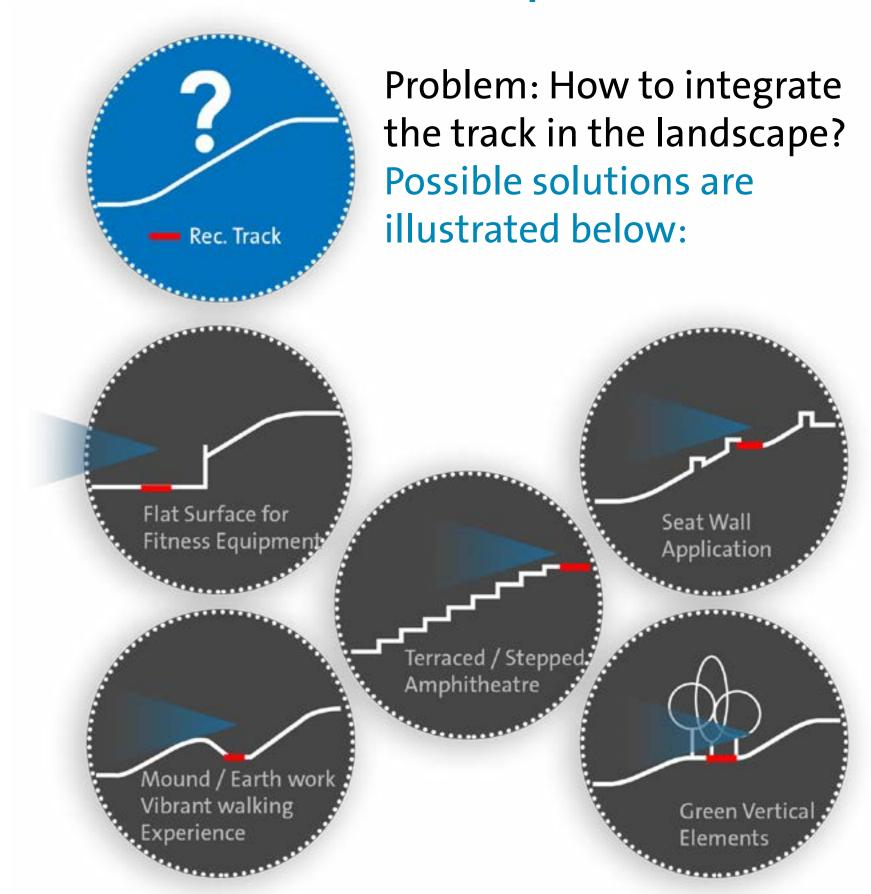




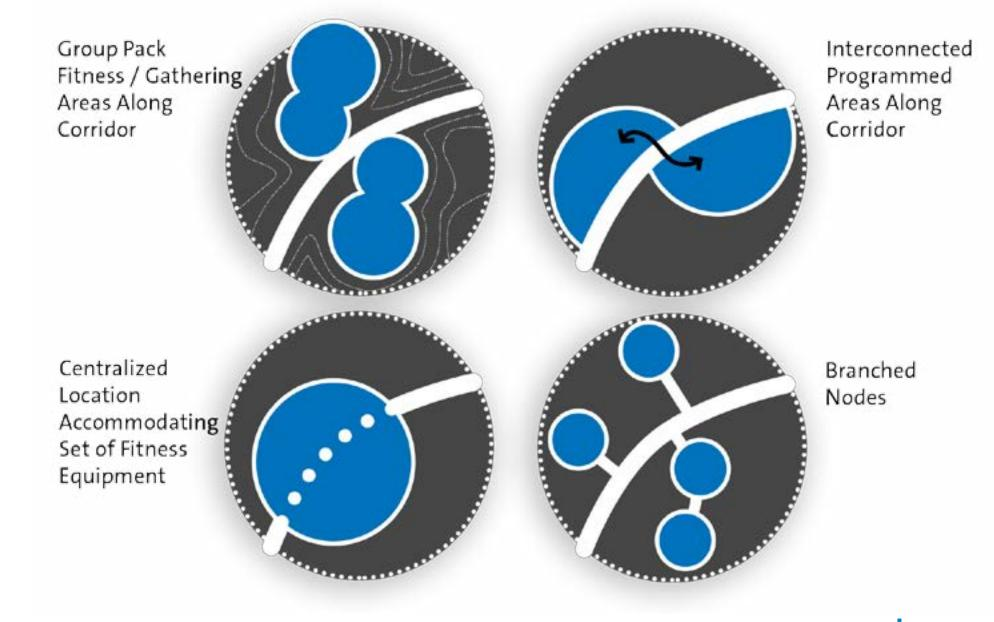




### Recreational Track Options



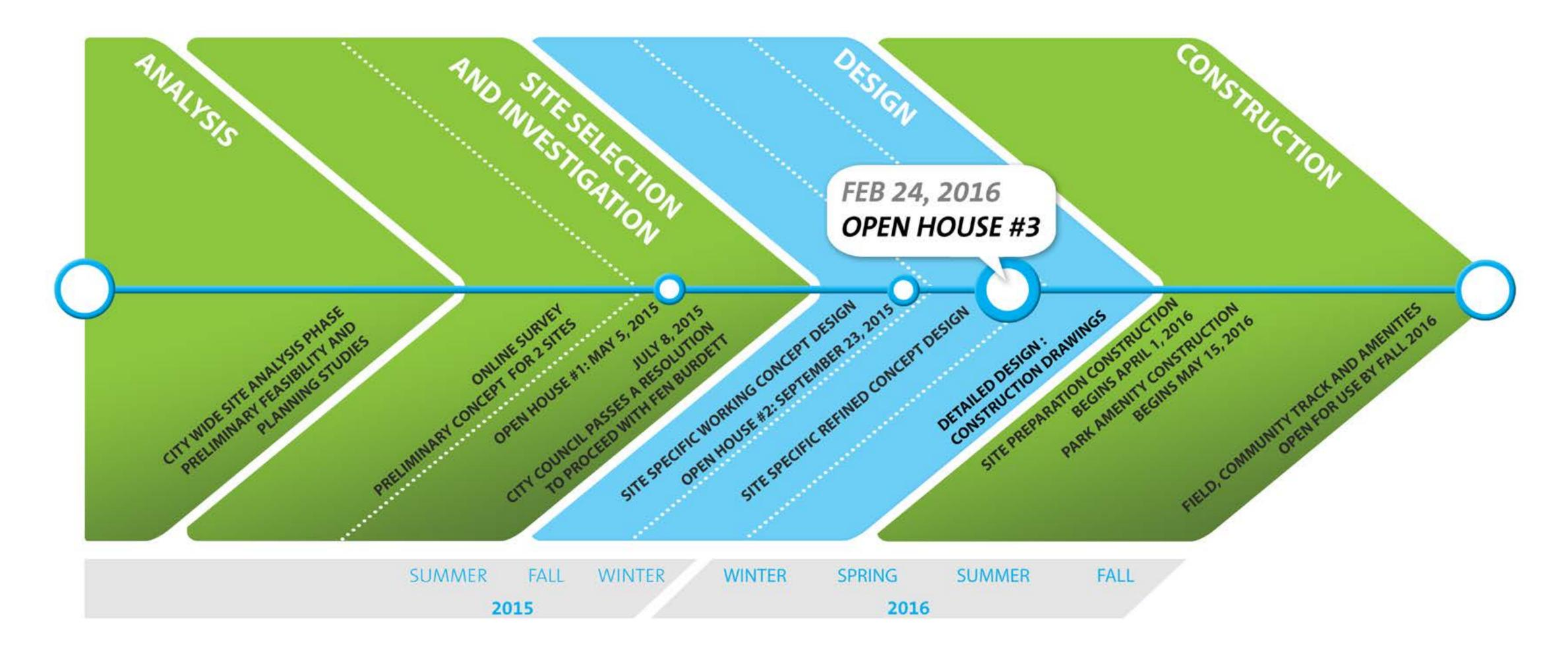
### Options to Arrange Fitness Areas Along Recreational Track



FEN BURDETT FEBRUARY 2016

### Next Steps

- We will review all public comments and feedback
- Design team will develop detailed design informed by all feedback



Thanks for attending our open house, we look forward to your comments!

Watch our website for updates on this exciting project and to fill out your online questionnaire:

www.cnv.org/FenBurdettATF

