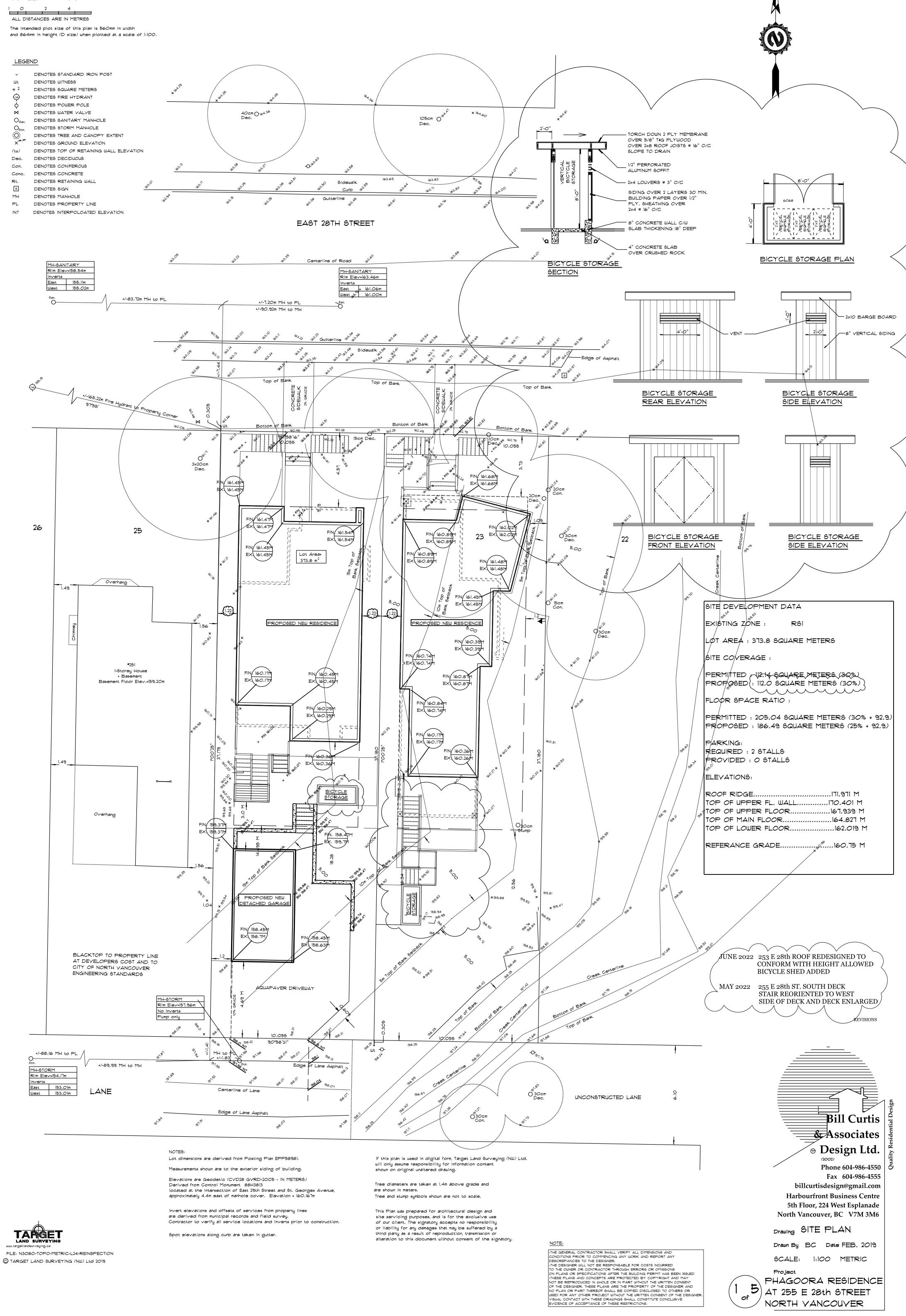
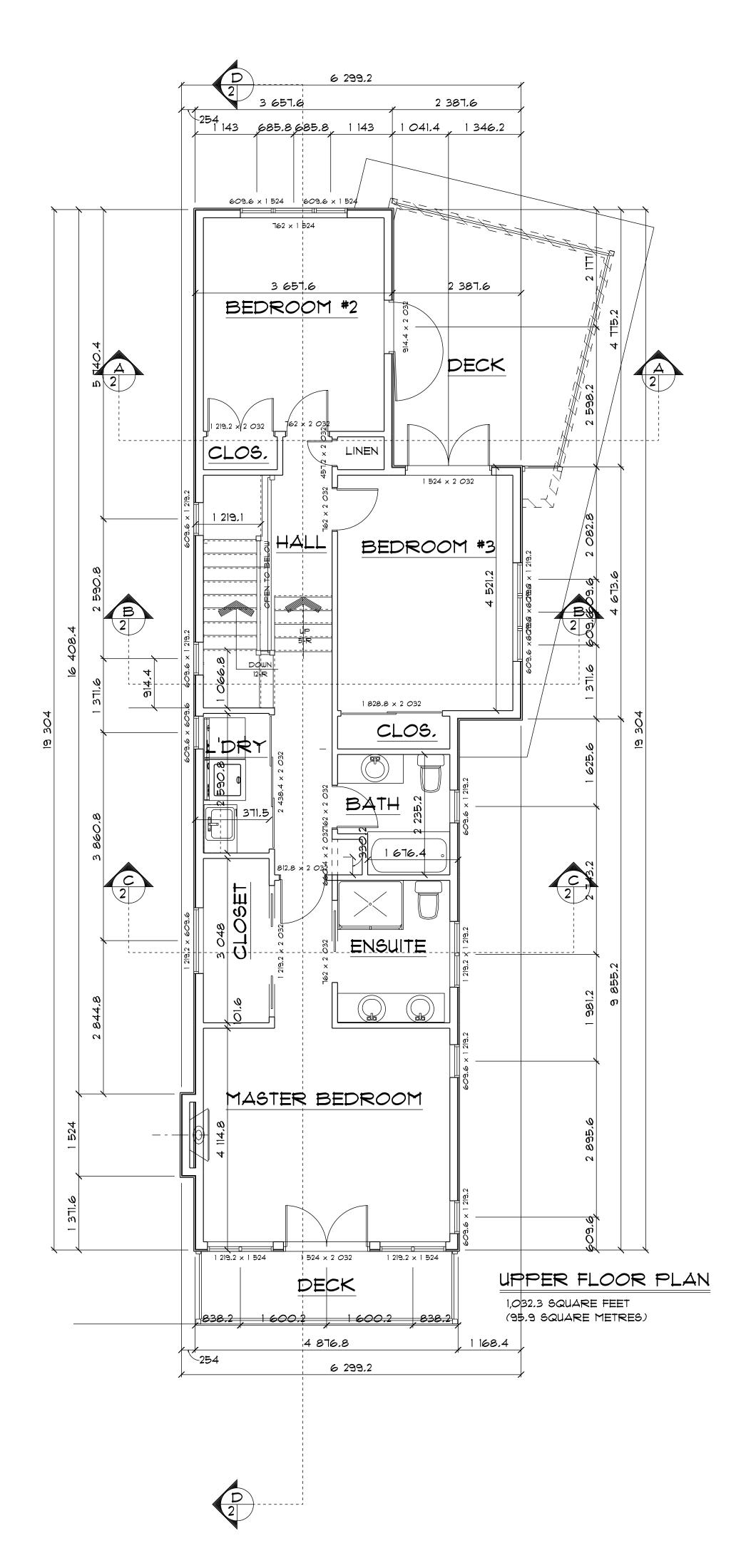
## TOPOGRAPHIC SITE PLAN OF LOT 24 BLOCK 237

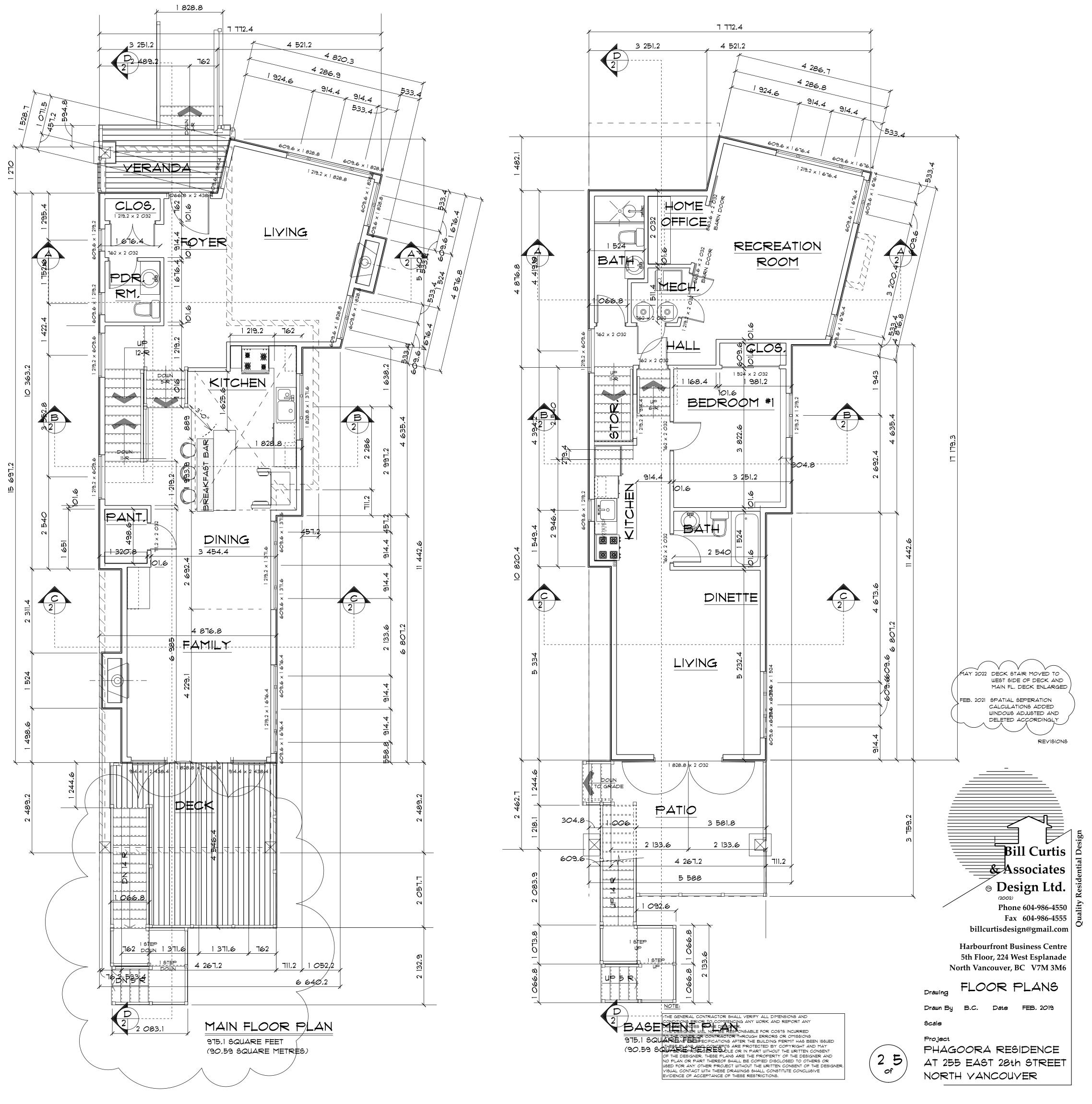
## DISTRICT LOT 546 GROUP 1 NWD PLAN 3293

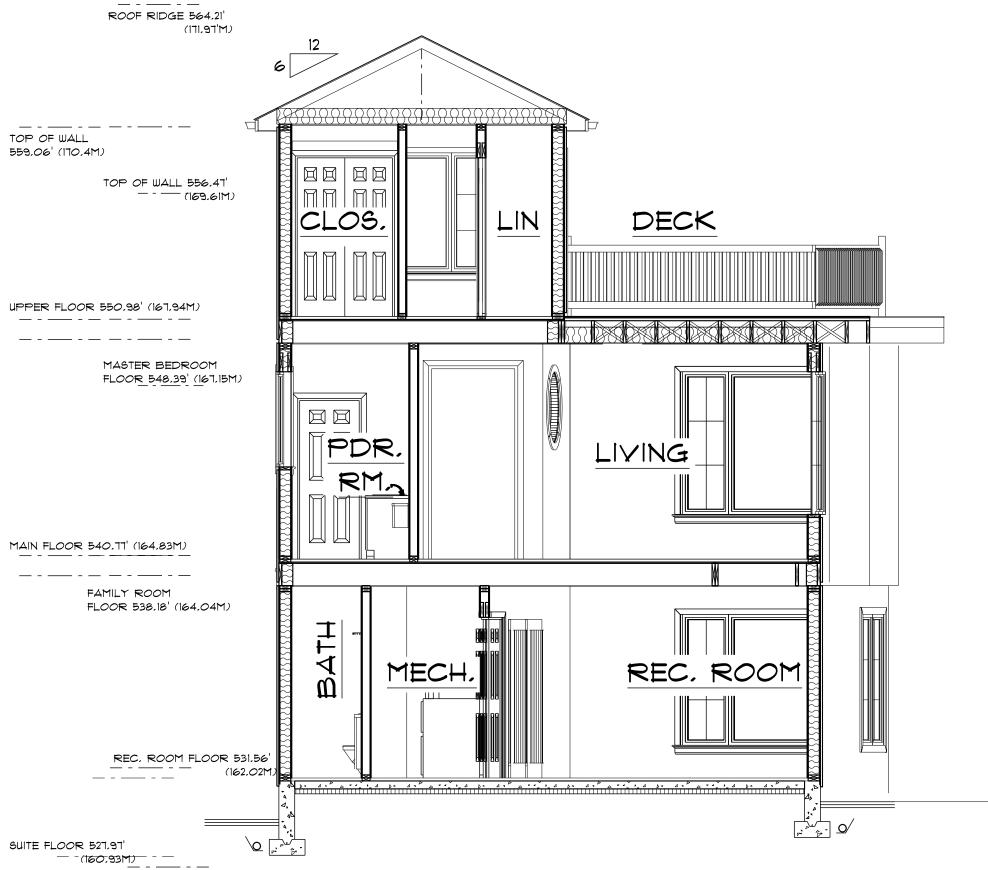
CIVIC ADDRESS: 253 East 28th Street, North Vancouver PID: 012-993-905

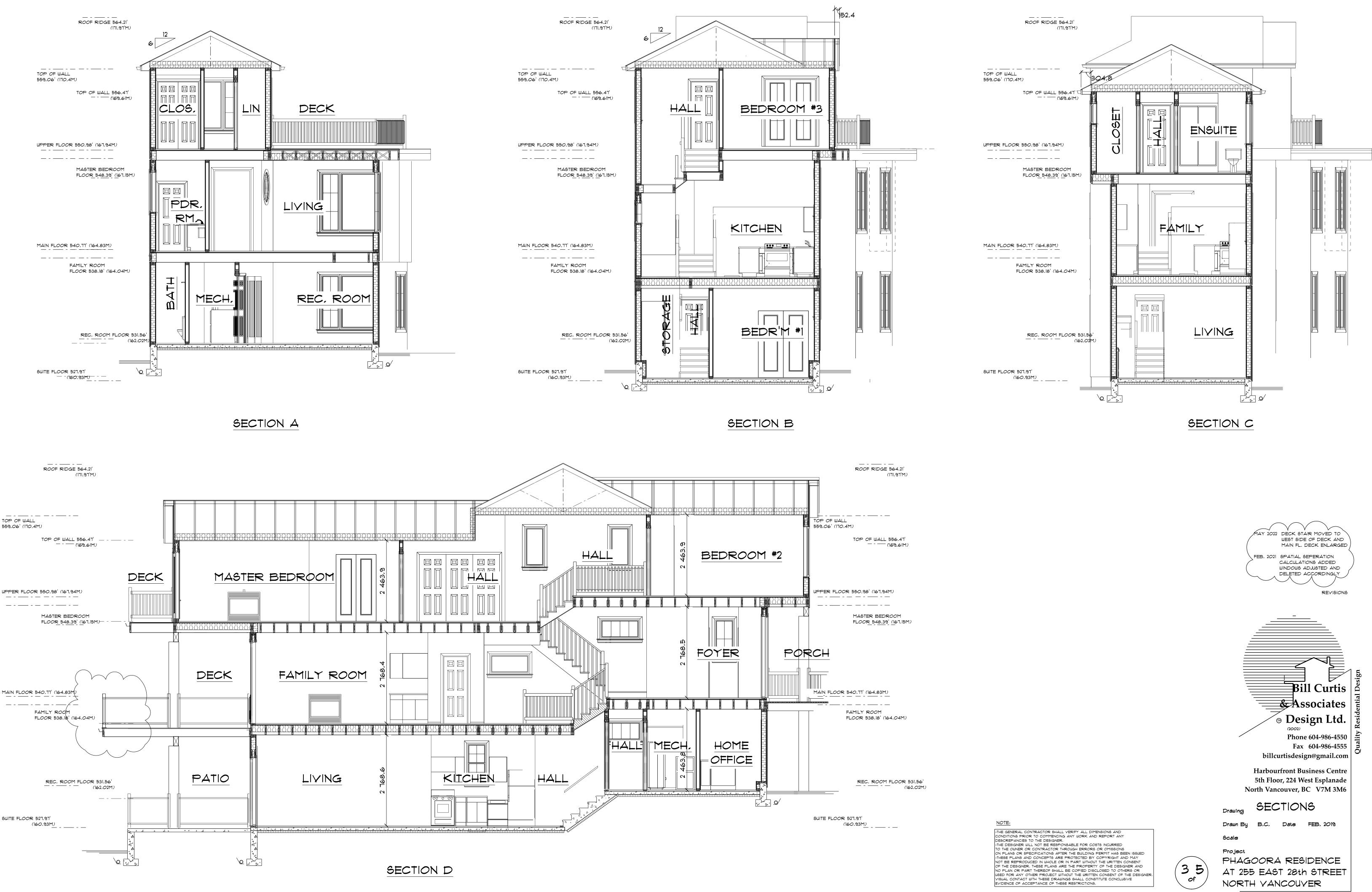
SCALE 1 : 100













SPATIAL SERPERATION CALCULATION 818.2 SQUARE FEET AT T' LIMITING DIS	NG: STANCE	SPATIAL SERPERATION CALCULAT 818.2 SQUARE FEET AT T' LIMITING 1 ALLOWS 90.76 SQUARE FEET OF UN

