### CITY OF NORTH VANCOUVER

# 1712 LONSDALE AVE

MIXED - USE DEVELOPMENT

DECEMBER 22, 2020

#### ARCHITECTURAL DRAWING SET

SHEET TITLE A0.1 PROJECT STATISTICS	<b>SCALE</b> NTS
A1.1 SURVEY OVERLAY	NTS
A1.2 SITE PLAN	1/8"=1'-
A2.1 LEVEL P2 PLAN	1/8"=1'-
A2.2 LEVEL P1 PLAN	1/8"=1'-
A2.3 LEVEL 1 PLAN	1/8"=1'-
A2.4 LEVEL 2 PLAN	1/8"=1'-
A2.5 LEVEL 3 - 6 PLAN	1/8"=1'-
A2.6 ROOF PLAN	1/8"=1'-
A3.1 ELEVATIONS	1/8"=1'-
A3.2 ELEVATIONS	1/8"=1'-
A4.1 SECTION A	1/8"=1'-
A4.2 SECTION B	1/8"=1'-
A5.1 SHADOW STUDIES	NTS

#### **STATISTICS**:

CIVIC ADDRESS:

1712 LONSDALE AVENUE, NORTH VANCOUVER, BC

LEGAL DESCRIPTION:

ZONING:

TOTAL SITE AREA: 2,360.8 SQ.M. (0.583 ACRES)

**BUILDING HEIGHT** 

PROPOSED 6 STOREYS

PROPOSED

<u>SETBACKS</u> REQUIRED

WEST - LONSDALE SOUTH - E 17TH STREET EAST - LANE

PROVIDED 8'-4" 12'-0"

NORTH

FLOOR SPACE RATIO ALLOWABLE

4.7.1(a) 2.80 FSR

71,151.0 SQ.FT. 71,151.9 SQ.FT.

2.80 FSR

ROOF:				
6TH FLOOR:	1,222.7 SQ.M.	(13,161.0 SQ.FT.) +	80.0 SQ.FT. (ADAPTABILITY)	13,241.0 SQ.FT.
5TH FLOOR :	1,222.7 SQ.M.	(13,161.0 SQ.FT.) +	80.0 SQ.FT. (ADAPTABILITY)	13,241.0 SQ.FT.
4TH FLOOR :	1,222.7 SQ.M.	(13,161.0 SQ.FT.) +	80.0 SQ.FT. (ADAPTABILITY)	13,241.0 SQ.FT.
3RD FLOOR:	1,222.7 SQ.M.	(13,161.0 SQ.FT.) +	80.0 SQ.FT. (ADAPTABILITY)	13,241.0 SQ.FT.
2ND FLOOR RESIDENTIAL:	27.6 SQ.M.	(297.0 SQ.FT.) +	1,346.0 SQ.FT. (AMENITY)	1,643.0 SQ.FT.
2ND FLOOR OFFICE:	775.5 SQ.M.	(8,348.0 SQ.FT.) +		8,348.0 SQ.FT.
1ST FLOOR RESIDENTIAL:	118.2 SQ.M.	(1,272.0 SQ.FT.) +	590.0 SQ.FT. (LOBBY)	1,862.0 SQ.FT.
1ST FLOOR COMMERCIAL:	798.0 SQ.M.	(8,590.0 SQ.FT.) +		8,590.0 SQ.FT.
PROPOSED FLOOR AREA:		NET AREA:		GROSS AREA:

(25,411.4 SQ.FT.)

#### PARKING:

COMMERCIAL SPACE [LEVEL-1]: # OF RESIDENTIAL SUITES:

13,674 SQ.FT.


		VEHICLE		SMALL CAR		ACCESSI	BLE
	REQUIRED	PROVIDED	ALLOWED	PROVIDED	REQUIRED	PROVIDE	D
COMMERCIAL		33					1
RESIDENTIAL	67	70				2	2
VISITORS	6	6				1	1
TOTAL:		109				3	4
I O A DINIC.							

#### LOADING:

REQUIRED PROVIDED

**BICYCLE PARKING:** 

DIOTOLL I AITIMO.			_		
	5	SHORT TERM		SECURE	
	REQUIRED	PROVIDED		REQUIRED	PROVIDED
COMMERCIAL	1	1		5	6
RESIDENTIAL	12	12		96	122
TOTAL:	13	13		101	128



Copyright. All rights reserved.
Reproduction in whole or in part is prohibited.
This drawing as an instrument of service is the property of the architect and may not be used in any way without the written permission of this office.

#### YAMAMOTO ARCHITECTURE

202 - 33 East 8th Avenue Vancouver, BC V5T 1R5 T - 604 731 1127 F - 604 731 1327

PROJECT —

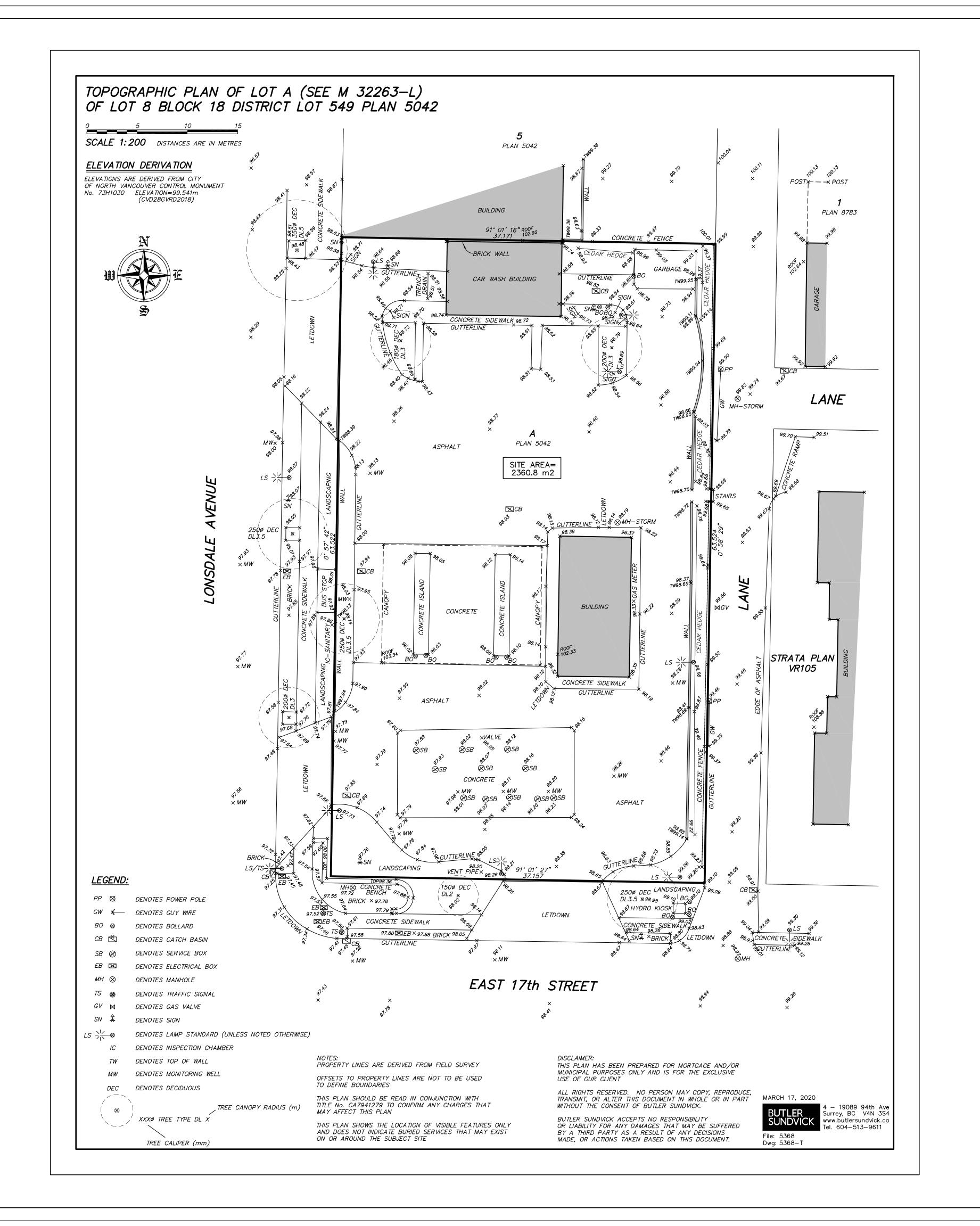
MIXED-USE

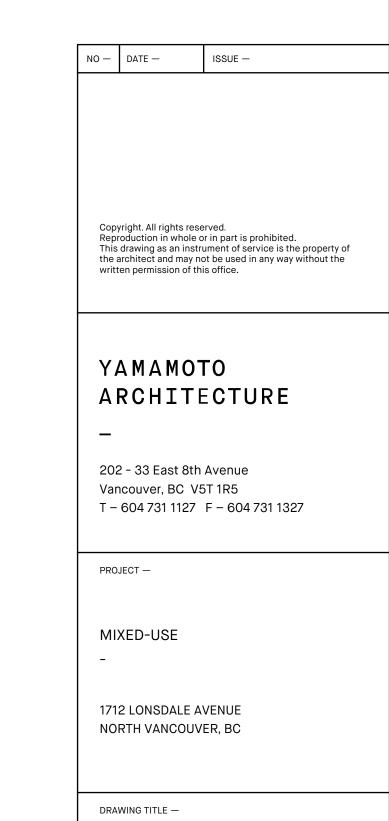
1712 LONSDALE AVENUE NORTH VANCOUVER, BC

DRAWING TITLE — STATISTICS

> SCALE - NTS SHEET NO. — DATE - DEC. 22, 2020 DRAWN —

PROJ NO - 2015 CHECKED —





SURVEY OVERLAY

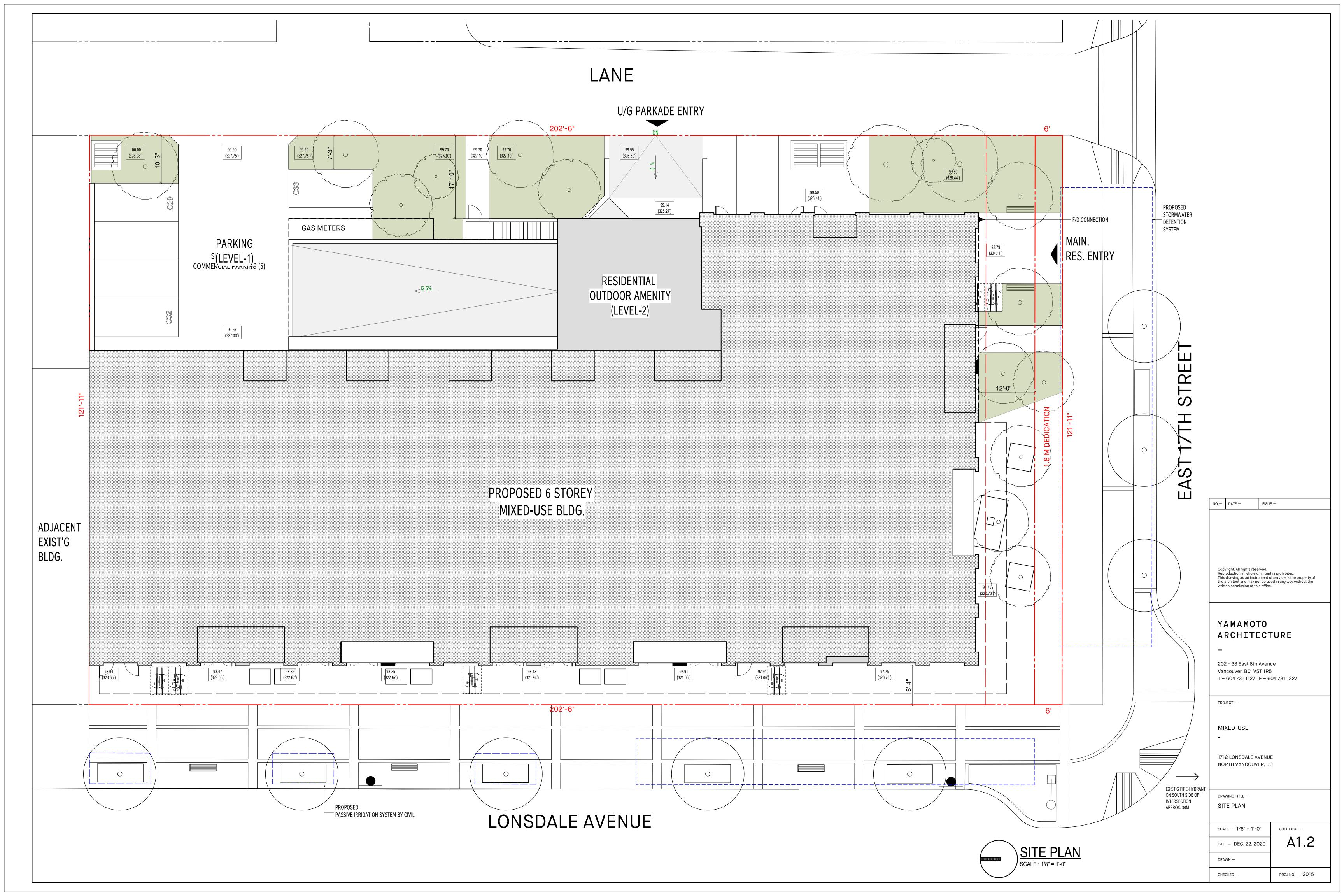
DATE - DEC. 22, 2020

SHEET NO. —

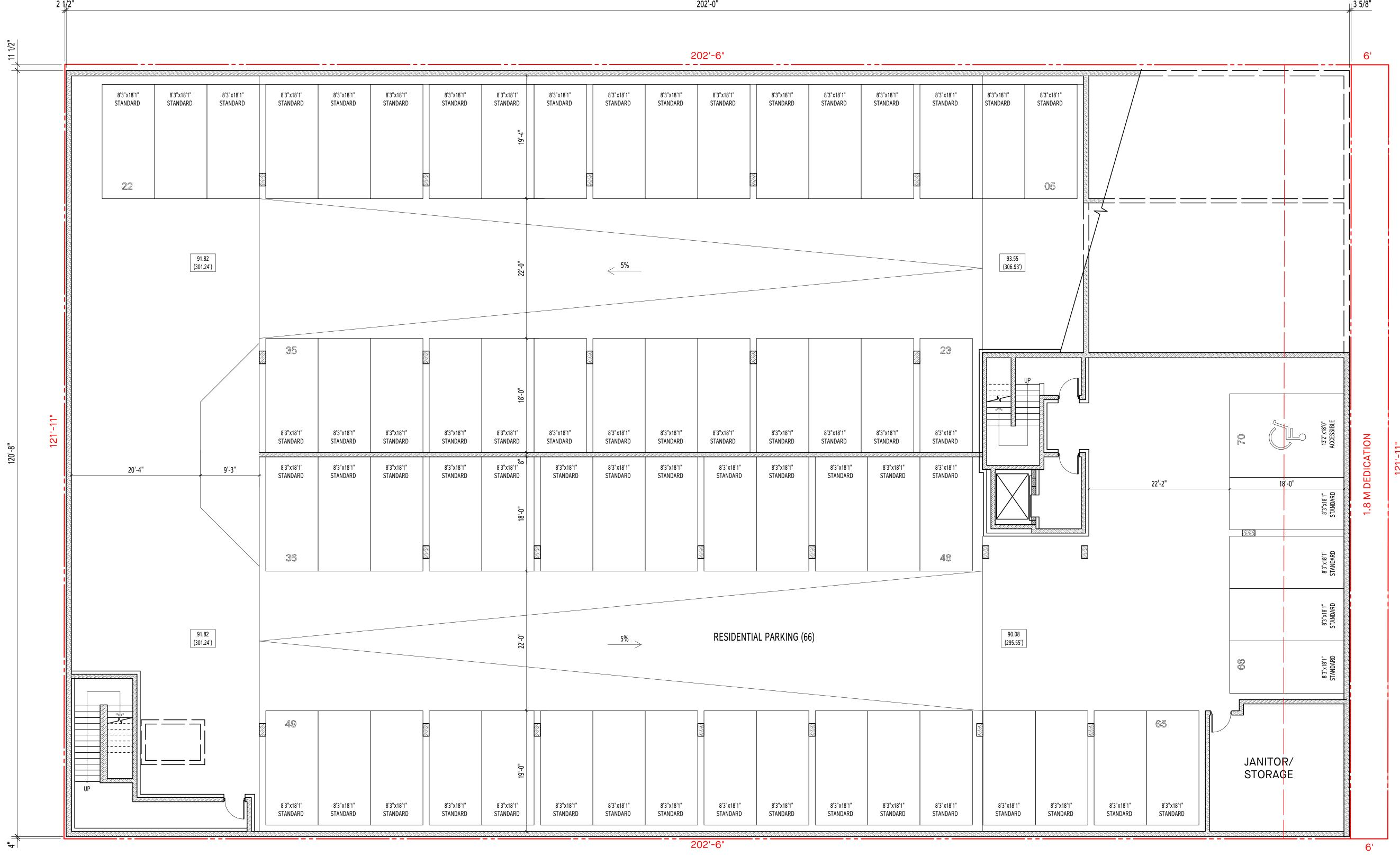
PROJ NO − 2015

SCALE - NTS

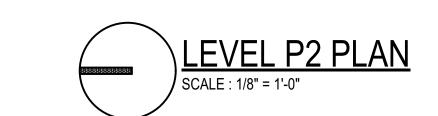
DRAWN —



# LANE



LONSDALE AVENUE



Copyright. All rights reserved.	
Copyright, All rights reserved.	
Copyright, All rights reserved.	
Reproduction in whole or in part is prohibited. This drawing as an instrument of service is the prop the architect and may not be used in any way withou	
written permission of this office.	
YAMAMOTO	
ARCHITECTURE	
_	
202 - 33 East 8th Avenue Vancouver, BC V5T 1R5	
T – 604 731 1127 F – 604 731 1327	

_
1712 LONSDALE AVENUE

NORTH VANCOUVER, BC

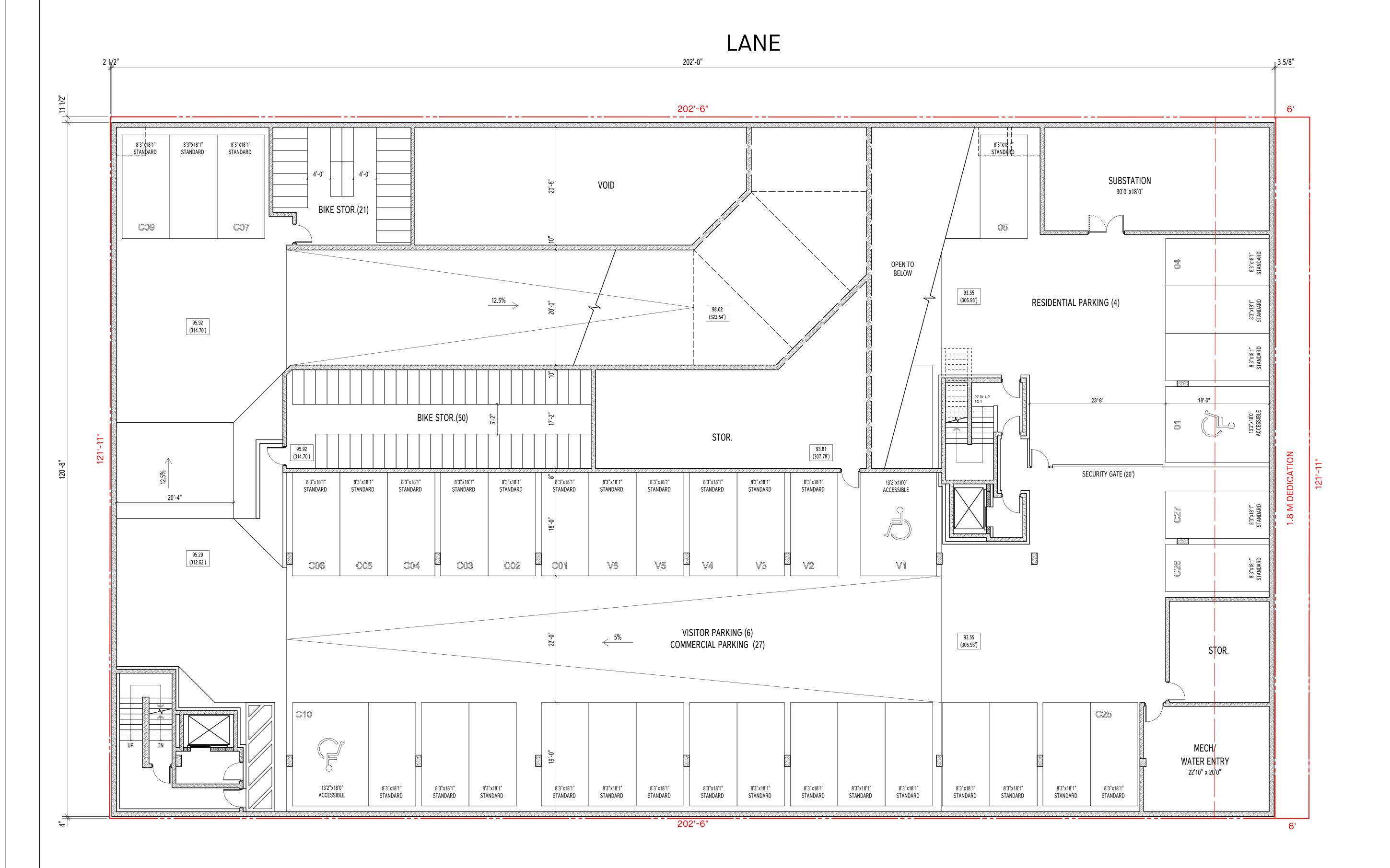
MIXED-USE

DRAWING TITLE —
LEVEL-P2 PLAN

CHECKED —

SCALE - 1/8" = 1'-0"	SHEET NO. —
DATE - DEC. 22, 2020	A2.
DRAWN - TM	

PROJ NO - 2015





MIXED-USE

1712 LONSDALE AVENUE
NORTH VANCOUVER, BC

DRAWING TITLE —
LEVEL-P1 PLAN

SCALE — 1/8" = 1'-0"

DATE — DEC. 22, 2020

DRAWN — TM

CHECKED —

PROJ NO — 2015

Copyright. All rights reserved.
Reproduction in whole or in part is prohibited.
This drawing as an instrument of service is the property of the architect and may not be used in any way without the written permission of this office.

YAMAMOTO

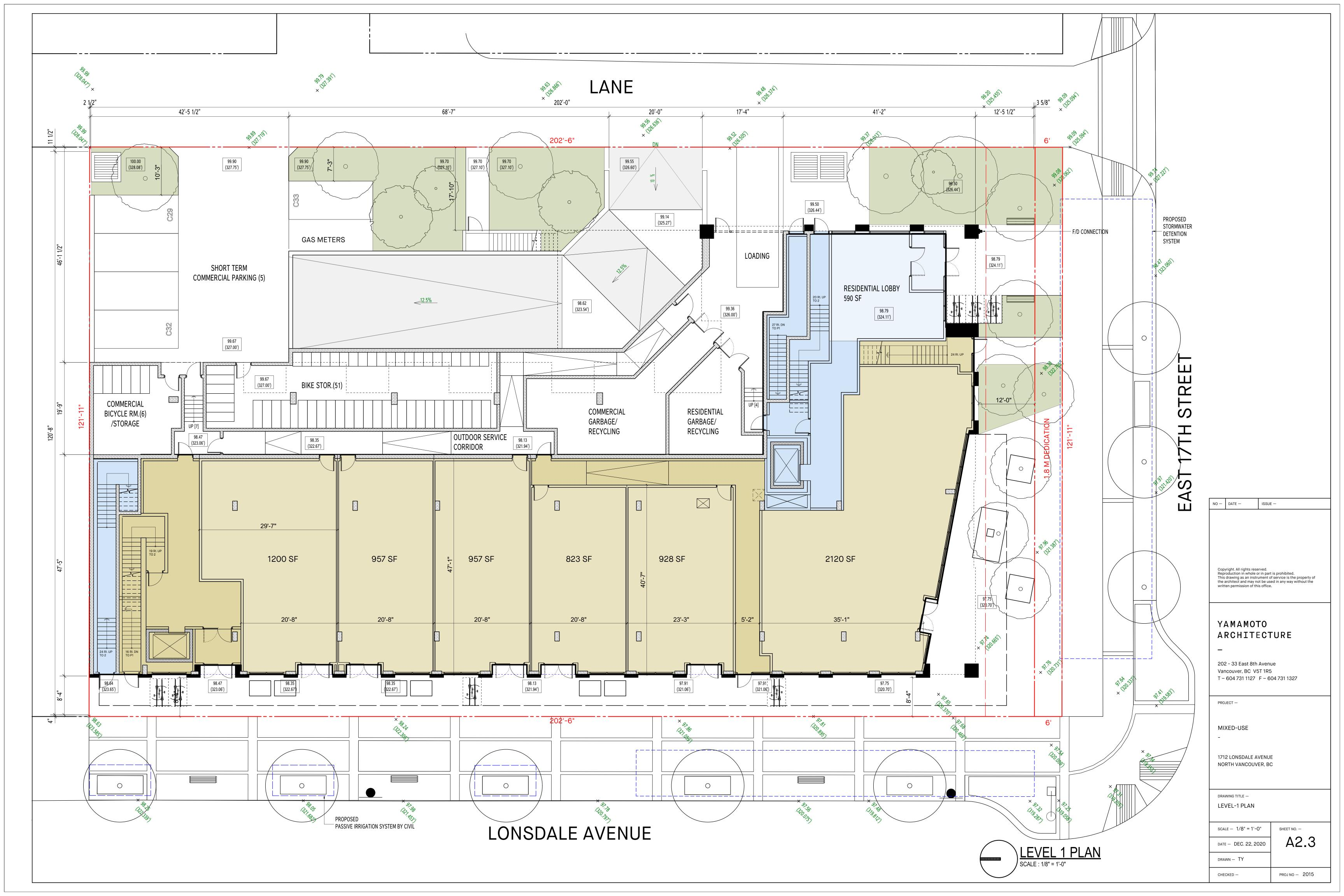
ARCHITECTURE

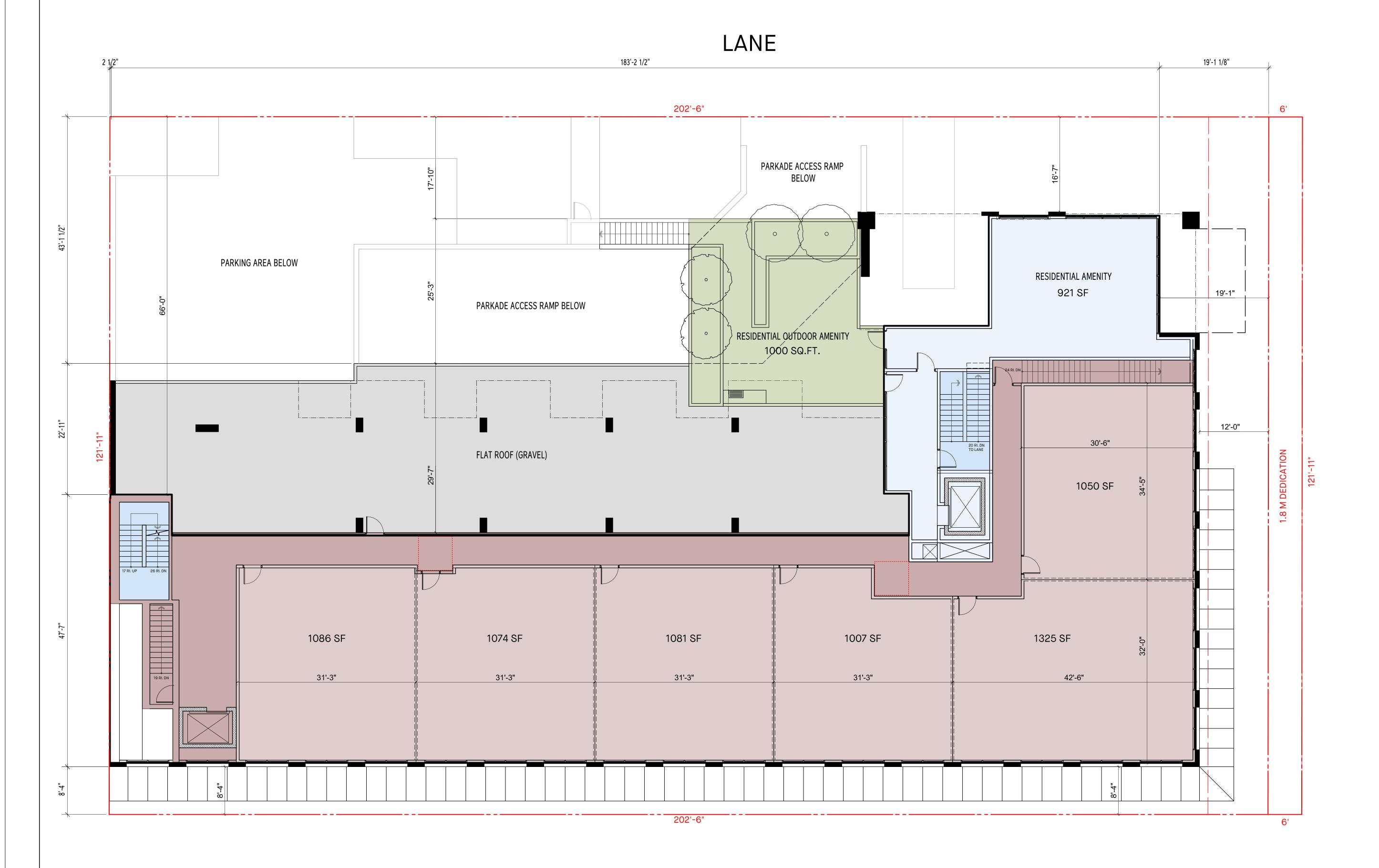
T - 604 731 1127 F - 604 731 1327

202 - 33 East 8th Avenue

Vancouver, BC V5T 1R5

PROJECT —





202 - 33 East 8th Avenue
Vancouver, BC V5T 1R5
T - 604 731 1127 F - 604 731 1327

PROJECT -
MIXED-USE
-
1712 LONSDALE AVENUE
NORTH VANCOUVER, BC

DRAWING TITLE -LEVEL-2 PLAN

SCALE - 1/8" = 1'-0"

DATE - DEC. 22, 2020

A2.4

DRAWN - TY

CHECKED —

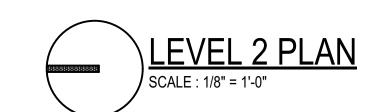
PROJ NO - 2015

YAMAMOTO

ARCHITECTURE

Copyright. All rights reserved.
Reproduction in whole or in part is prohibited.
This drawing as an instrument of service is the property of the architect and may not be used in any way without the written permission of this office.

LONSDALE AVENUE





LEVEL 3 - 6 PLAN

Copyright. All rights reserved.
Reproduction in whole or in part is prohibited.
This drawing as an instrument of service is the property of the architect and may not be used in any way without the written permission of this office.

YAMAMOTO
ARCHITECTURE

—

202 - 33 East 8th Avenue
Vancouver, BC V5T 1R5
T - 604 731 1127 F - 604 731 1327

PROJECT —

MIXED-USE
—

1712 LONSDALE AVENUE
NORTH VANCOUVER, BC

DRAWING TITLE —
LEVEL-3 - 6 PLAN

SCALE — 1/8" = 1'-0" SHEET NO. —

DATE - DEC. 22, 2020

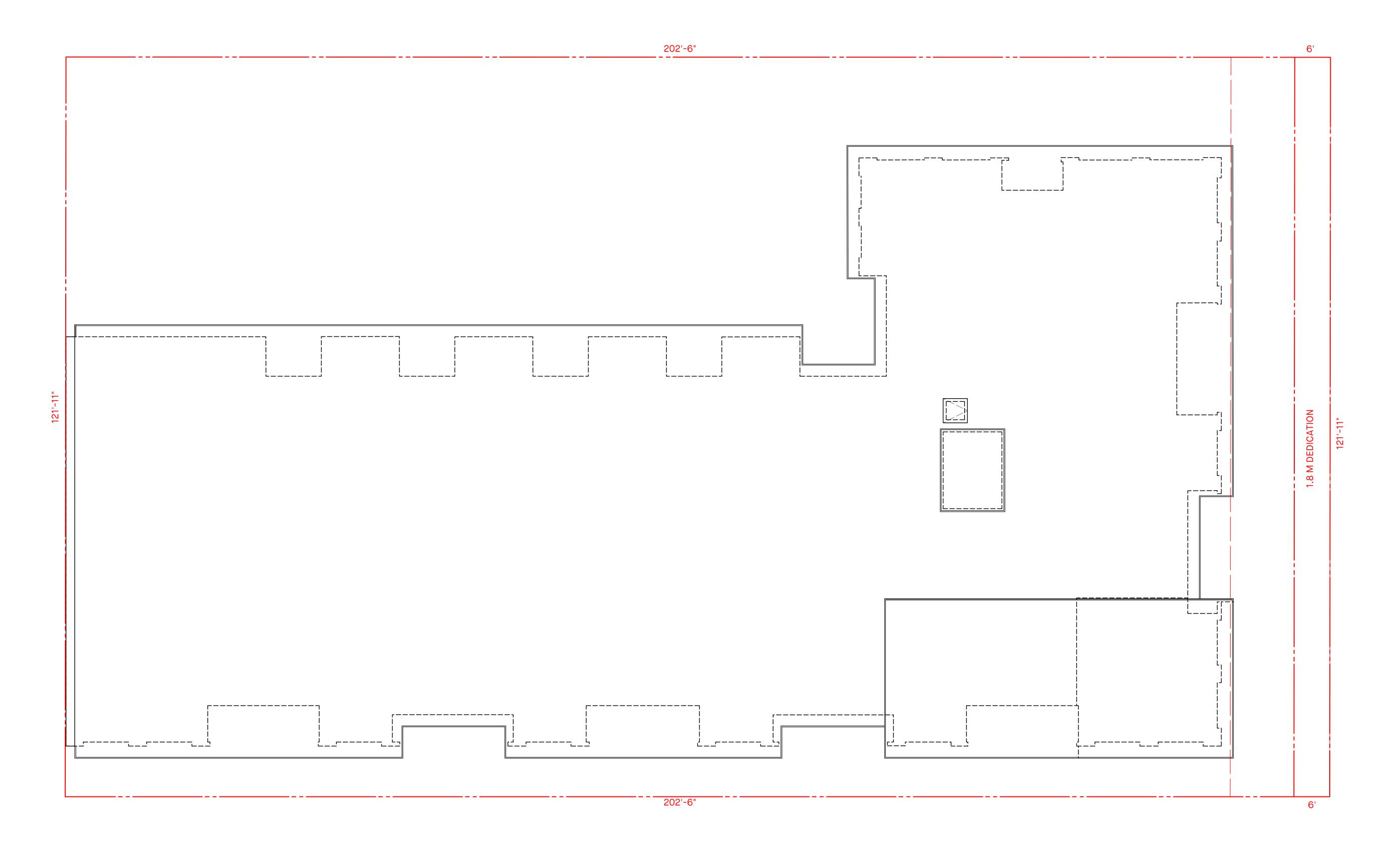
DRAWN - TY

CHECKED —

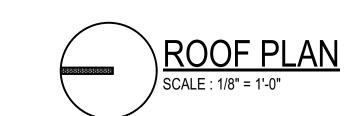
A2.5

PROJ NO - 2015

## LANE



LONSDALE AVENUE



Copyright. All rights reserved.
Reproduction in whole or in part is prohibited.
This drawing as an instrument of service is the property of the architect and may not be used in any way without the written permission of this office.

YAMAMOTO
ARCHITECTURE

—

202 - 33 East 8th Avenue
Vancouver, BC V5T 1R5
T - 604 731 1127 F - 604 731 1327

PROJECT —

MIXED-USE
—

1712 LONSDALE AVENUE
NORTH VANCOUVER, BC

DRAWING TITLE —
ROOF PLAN

SCALE — 1/8" = 1'-0" SHEET NO. —

DATE - DEC. 22, 2020

PROJ NO - 2015

DRAWN —



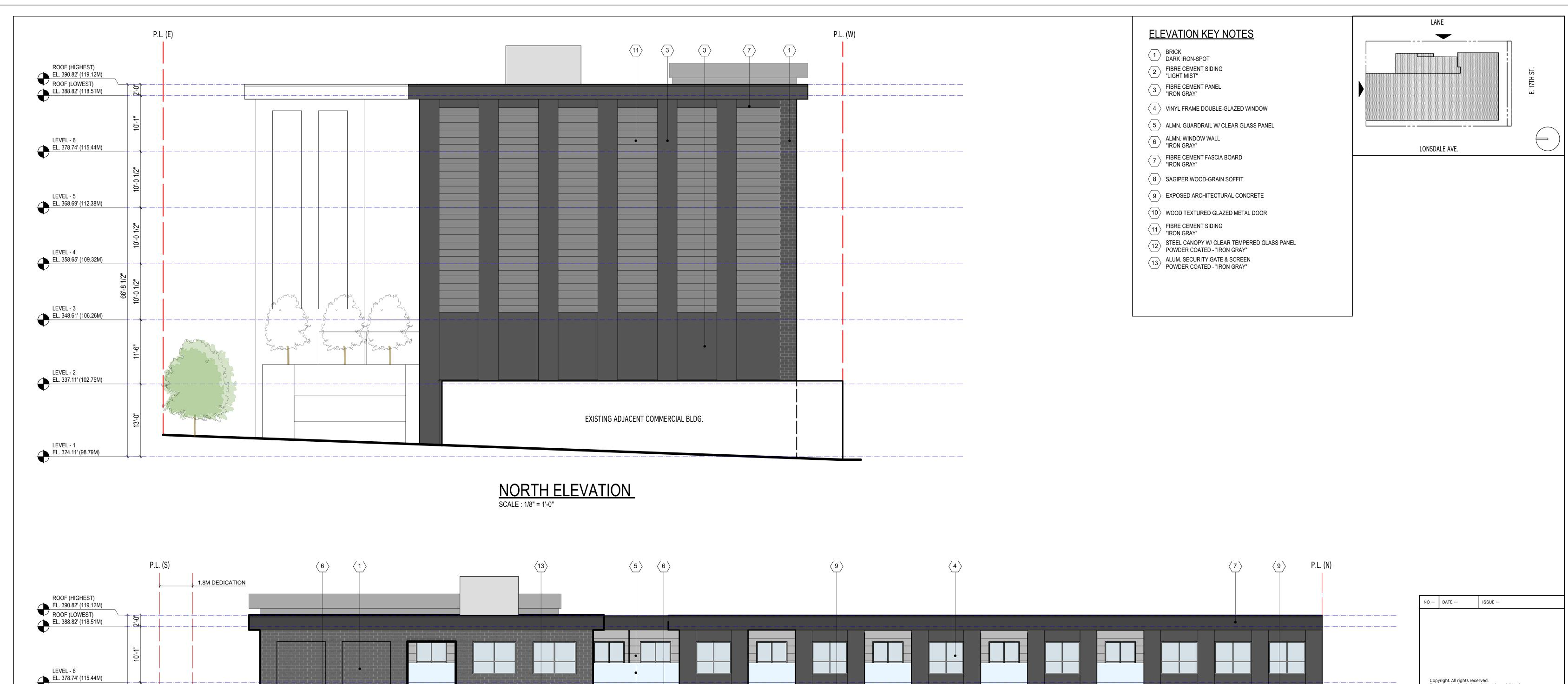
WEST ELEVATION [LONSDALE AVE.]
SCALE: 1/8" = 1'-0"

DATE - DEC. 22, 2020

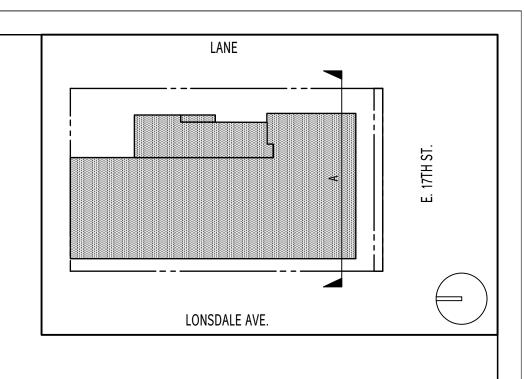
DRAWN - SHEET NO. 
A3.1

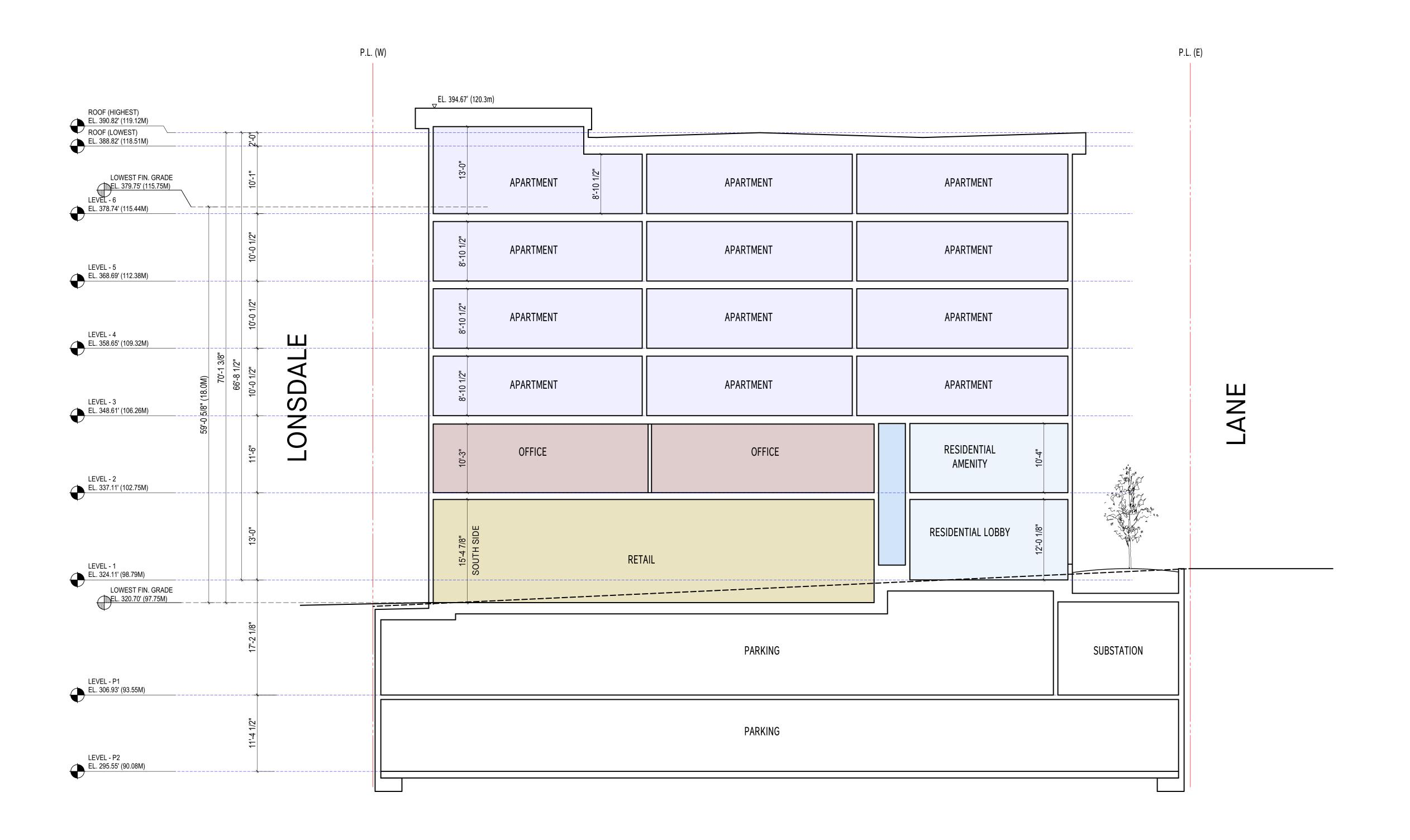
 $\mathsf{CHECKED} -\\$ 

PROJ NO − 2015









Copyright. All rights reserved.
Reproduction in whole or in part is prohibited.
This drawing as an instrument of service is the property of the architect and may not be used in any way without the written permission of this office.

YAMAMOTO ARCHITECTURE

202 - 33 East 8th Avenue Vancouver, BC V5T 1R5 T - 604 731 1127 F - 604 731 1327

PROJECT —

MIXED-USE

1712 LONSDALE AVENUE NORTH VANCOUVER, BC

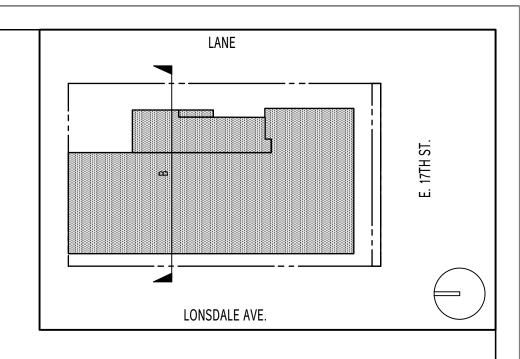
DRAWING TITLE — SECTION A

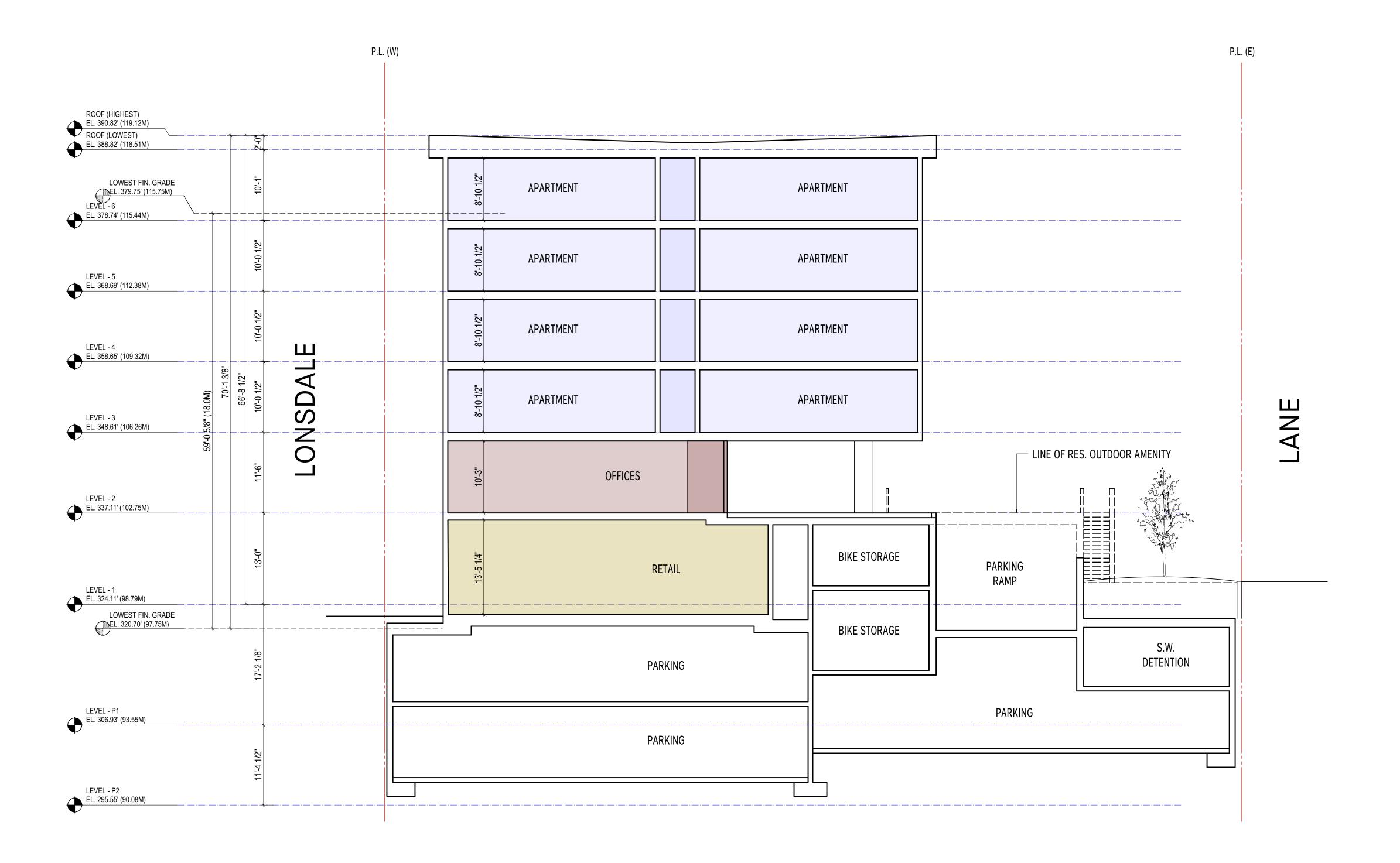
CHECKED —

SCALE - 1/8" = 1'-0"SHEET NO. — DATE - DEC. 22, 2020

A4.1 DRAWN —

PROJ NO - 2015





Copyright. All rights reserved.
Reproduction in whole or in part is prohibited.
This drawing as an instrument of service is the property of the architect and may not be used in any way without the written permission of this office.

YAMAMOTO ARCHITECTURE

202 - 33 East 8th Avenue Vancouver, BC V5T 1R5 T - 604 731 1127 F - 604 731 1327

PROJECT —

MIXED-USE

1712 LONSDALE AVENUE NORTH VANCOUVER, BC

DRAWING TITLE — SECTION B

CHECKED —

SCALE - 1/8" = 1'-0"SHEET NO. — A4.2 DATE - DEC. 22, 2020

PROJ NO - 2015

DRAWN —



Copyright. All rights reserved.
Reproduction in whole or in part is prohibited.
This drawing as an instrument of service is the property of the architect and may not be used in any way without the written permission of this office. YAMAMOTO ARCHITECTURE 202 - 33 East 8th Avenue Vancouver, BC V5T 1R5 T - 604 731 1127 F - 604 731 1327 PROJECT — MIXED-USE 1712 LONSDALE AVENUE NORTH VANCOUVER, BC DRAWING TITLE — SHADOW STUDIES SCALE - NTS SHEET NO. — A5.1 DATE - DEC. 22, 2020 DRAWN — PROJ NO - 2015 CHECKED —