

201 - 318 Homer Street, Vancouver British Columbia Canada V6B 2V2

t: 778 386 4414 e: studio@weareconsidered.com

w: www.weareconsidered.com

general notes

This drawing is an instrument of service, remains the property considered design inc and may not be reproduced without the permission of considered design inc.

All information shown on this drawing is for use in this specific project and shall not be used without written consent of considered design inc.

DO NOT SCALE FROM THIS DRAWING

All dimensions are to be verified by the contractor, use figured dimensions only. Any discrepancies shall be brought to the attention of the Landscape Architect prior to the commencement of work on site.

THIS DRAWING SHALL NOT BE USED FOR CONSTRUCTION PURPOSES UNTIL ISSUED FOR IFC

REZONING/ DE APPLICATION

N 13.06.2017

revision

date

project

127 EAST 12TH AVENUE

egal

LOT E PLAN 6880 BLOCK 85 DISTRICT LOT 549 NEW WESTMINSTER DISTRICT PLAN 750

drawing

GROUND FLOOR -LANDSCAPE GENERAL ARRANGEMENT

scale AS SHOWN

drawn

JP

checked

eference

number

L1_L1



ALL PLANT MATERIALS AND LABOUR TO CONFORM TO BCSLA/BCLNA STANDARDS (2012 ED).

ALL PLANT MATERIAL TO BE INSPECTED PRIOR TO DELIVERY ON SITE. CONTRACTOR TO ARRANGE FOR INSPECTION AND MATERIAL TO ASSEMBLED IN ONE LOCATION FOR REVIEW.

IMPORTED SOIL SHALL BE A SANDY LOAM OR LOAMY SAND TEXTURE (NO LESS THAN 50% SAND BY WEIGHT) CONTAINING 4 AND 15% ORGANINC MATTER (DRY WEIGHT BASIS). SOIL SHALL VIRTUALLY FREE FROM SUBSOIL, WOOD, INCLUDING WOODY PLANT PARTS, WEEDS, TOXIC MATERIALS, STONES OVER 30MM, AND FOREIGN OBJECTS. SOIL SHALL BE FREE FROM COUCHGRASS, EQUISETUM, CONVULVULUS AND OTHER NOXIOUS WEEDS OR SEEDS OR PARTS THEREOF.

AND BE TREATED AS PER SECTION 6.2..3 TO 6.2..7 INCLUSIVE OF THE 2012 BCLNA STANDARDS.

SHRUBS (2L IN TABLE 6-3 OF THE 2012 BCLNA IT SHALL POSSESS THE FOLLOWING QUALITIES:

*COARSE GRAVEL (LARGER THAN 25MM): 0-1% *ALL GRAVEL (LARGER THAN 2MM): 0-5% *SAND (LARGER THAN.O5MM AND SMALLER THAN 2MM): 50-70% *SILT (LARGER THAN .002MM AND SMALLER THAN .05MM): 10-25% *CLAY (SMALLER THAN .002MM): 0-20% *CLAY AND SILT COMBINED: MAXIMUM 25%

DRAINAGE: PERCOLATION SHALL BE SUCH THAT NO STANDING WATER IS VISIBLE 60 MINUTES AFTER AT LEAST 10 MINUTES OF MODERATE TO HEAVY RAIN OR IRRIGATION.

TABLE 6-5 OF THE 2012 BCLNA STANDARDS:

TREES (10m2 PER TREE) 30" SHRUBS GROUNDCOVERS

COMPLETION REVIEW BEDS TO HAVE 2" MULCH LAYER CONSISTING OF ORGANIC COMPOSTED BARK APPLIED.

PLANTED AREAS TO HAVE PERMANENT HIGH EFFICIENCY

45 DAYS FOLLOWING SUBSTANTIAL COMPLETION.

ON PLANT MATERIAL

CONSULTANT TO APPROVE SOIL BEFORE INSTALLATION. THIS DOES NOT PRECLUDE THE CONSULTANT FROM PERFORMING AN INDEPENDANT SOIL ANALYSIS

IMPORTED TOPSOIL SHALL CONFORM TO

GROWING MEDIUM SHALL CONFORM TO LEVEL 1 LOW TRAFFIC LAWN AREAS, TREES AND LARGE STANDARDS).

TEXTURE-

ORGANIC CONTENT: 3-10%

Acidity: 6.0-7.0

MINIMUM SOIL DEPTH TO BE AS PER

Over prepared Over structure

SOIL DEPTHS WILL BE CHECKED AT TIME OF SUBSTANTIAL

IRRIGATION SYSTEM

CONTRACTOR TO PROVIDE MAINTENANCE FOR PERIOD OF

CONTRACTOR TO PROVIDE WRITTEN 1 YEAR WARRANTY

CONTRACTOR TO PROVIDE COPY OF SOIL TEST TO LANDSCAPE CONSULTANT 3 WEEKS **PRIOR** TO DELIVERY ON-SITE. TEST TO BE PERFORMED BY AN INDEPENDANT LAB AND IS TO INCLUDE RECOMMENDATIONS FOR BOTH LAWN AND PLANTING BEDS.

AT TIME OF SUBSTANTIAL COMPLETION. CONTRACTOR WILL BE RESPONSIBLE FOR REMOVAL AND REPLACEMENT OF SOIL THAT DOES NOT MEET SPECIFICATIONS AT NO EXTRA COST TO CLIENT.

CONTRACTOR TO PROVIDE WRITTEN 1 YEAR WARRANTY ON SOIL SPECIFICATIONS. AN INDEPENDANT SOIL TEST TO BE PROVIDED 1 WEEK PRIOR TO END OF 1 YEAR WARRANTY PERIOD CONTRACTOR TO PROVIDE SOIL AMMENDMENTS TO BRING SOIL UP TO QUALITY RECOMMENDED IN SOILS REPORT.

ALL PLANTS TO BE NURSERY GROWN

DO NOT SCALE FROM THIS DRAWING

of considered design inc.

e: studio@weareconsidered.com w: www.weareconsidered.com

201 - 318 Homer Street,

Vancouver British Columbia

t: 778 386 4414

general notes

Canada V6B 2V2

All dimensions are to be verified by the contractor, use figured dimensions only. Any discrepancies shall be brought to the attention of the Landscape Architect prior to the commencement

This drawing is an instrument of service, remains the property considered design inc and may not be reproduced without the permission of considered design inc.

specific project and shall not be used without written consent

All information shown on this drawing is for use in this

considered design inc[⊕]

THIS DRAWING SHALL NOT BE USED FOR CONSTRUCTION PURPOSES UNTIL ISSUED FOR IFC

date

13.06.2017

REZONING/ DE APPLICATION

revision

project

127 EAST 12TH AVENUE

LOT E PLAN 6880 BLOCK 85 DISTRICT LOT 549 NEW WESTMINSTER DISTRICT PLAN 750

drawing

GROUND FLOOR-LANDSCAPE PLANTING PLAN



scale AS SHOWN drawn checked

reference

| | ID | Qty | Botanical Name | Common Name | Scheduled Size | Remarks |
|--|---------|------|---|------------------------------|----------------|----------------------------------|
| | BnH M/S | 10 | Betula nigra 'Heritage' M/S | Heritage River Birch (R) | M/S 8-10' | Full crown/ Multi Stem 3-5 Stems |
| | Eh | 66 | Equisetum hyemale | Horsetail Reed | #1 Cont | Full & Bushy |
| | FgEB | 540 | Festuca glauca 'Elijah Blue' | Elijah Blue Fescue | #1 Cont. | Full & Bushy |
| | LsA | 292 | Luzula sylvatica 'Aurea' | Greater Wood Rush | #1 Cont | Full & Bushy |
| | MsML | 76 | Miscanthus sinensis 'Morning Light' | Morning Light Maiden Grass | #2 Cont | Full & Bushy |
| | Pa | 153 | Pennisetum alopecuroides 'Little Bunny' | Dwarf Fountain Grass | #1 Cont. | Full & Bushy |
| | PtGC | 1190 | Pachysandra terminalis 'Green Carpet' | Green Carpet Japanese Spurge | 4" Cont. | Full & Bushy |
| | TmH | 183 | Taxus x media 'Hicksii' | Hick`S Yew | 6' B&B | Full & Bushy |

201 - 318 Homer Street, Vancouver British Columbia

Canada V6B 2V2

t: 778 386 4414
e: studio@weareconsidered.com

w: www.weareconsidered.com

general notes

This drawing is an instrument of service, remains the property considered design inc and may not be reproduced without the permission of considered design inc.

All information shown on this drawing is for use in this specific project and shall not be used without written consent of considered design inc.

DO NOT SCALE FROM THIS DRAWING

All dimensions are to be verified by the contractor, use figured dimensions only. Any discrepancies shall be brought to the attention of the Landscape Architect prior to the commencement of work on site.

THIS DRAWING SHALL NOT BE USED FOR CONSTRUCTION PURPOSES UNTIL ISSUED FOR IFC

SUE

REZONING/ DE APPLICATION

13.06.2017

revision

date

p

127 EAST 12TH AVENUE

leg

LOT E PLAN 6880 BLOCK 85 DISTRICT LOT 549 NEW WESTMINSTER DISTRICT PLAN 750

draw

GROUND FLOOR -LANDSCAPE HARDSCAPE

seal

1

scale AS SHOWN

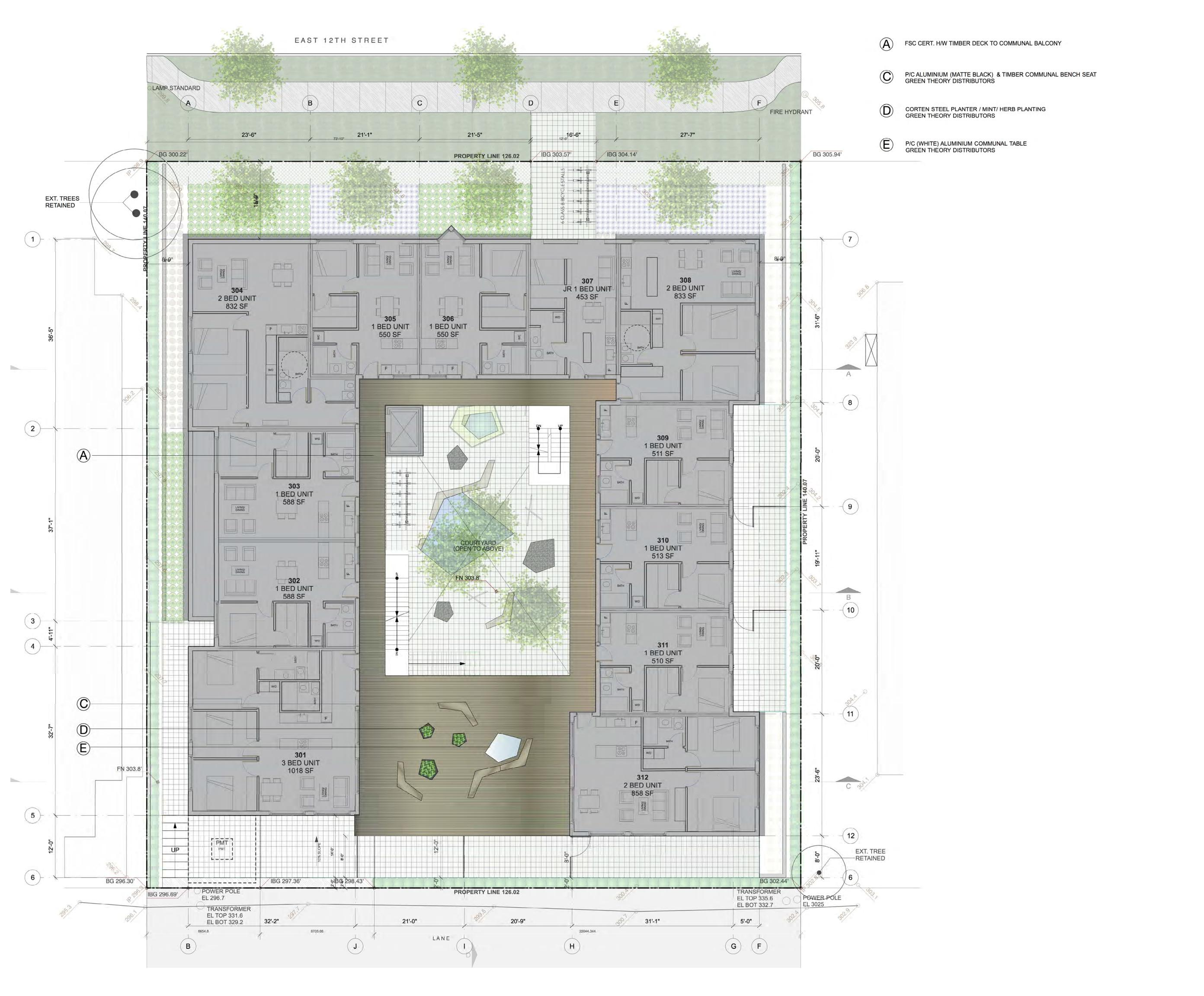
drawn

checked

JP

eference

L1_L5



201 - 318 Homer Street, Vancouver British Columbia Canada V6B 2V2

V6B 2V2

t: 778 386 4414
e: studio@weareconsidered.com

w: www.weareconsidered.com

general notes

This drawing is an instrument of service, remains the property considered design inc and may not be reproduced without the permission of considered design inc.

All information shown on this drawing is for use in this specific project and shall not be used without written consent of considered design inc.

DO NOT SCALE FROM THIS DRAWING

All dimensions are to be verified by the contractor, use figured dimensions only. Any discrepancies shall be brought to the attention of the Landscape Architect prior to the commencement of work on site.

THIS DRAWING SHALL NOT BE USED FOR CONSTRUCTION PURPOSES UNTIL ISSUED FOR IFC

issue

UNIO/ DE ABBLIOA

REZONING/ DE APPLICATION

13.06.2017

date

revision

....

proj

127 EAST 12th AVENUE

legal

LOT E PLAN 6880 BLOCK 85 DISTRICT LOT 549 NEW WESTMINSTER DISTRICT PLAN 750

drawing

LEVEL 3 LANDSCAPE GENERAL ARRANGEMENT

seal

AS SHOWN

scale

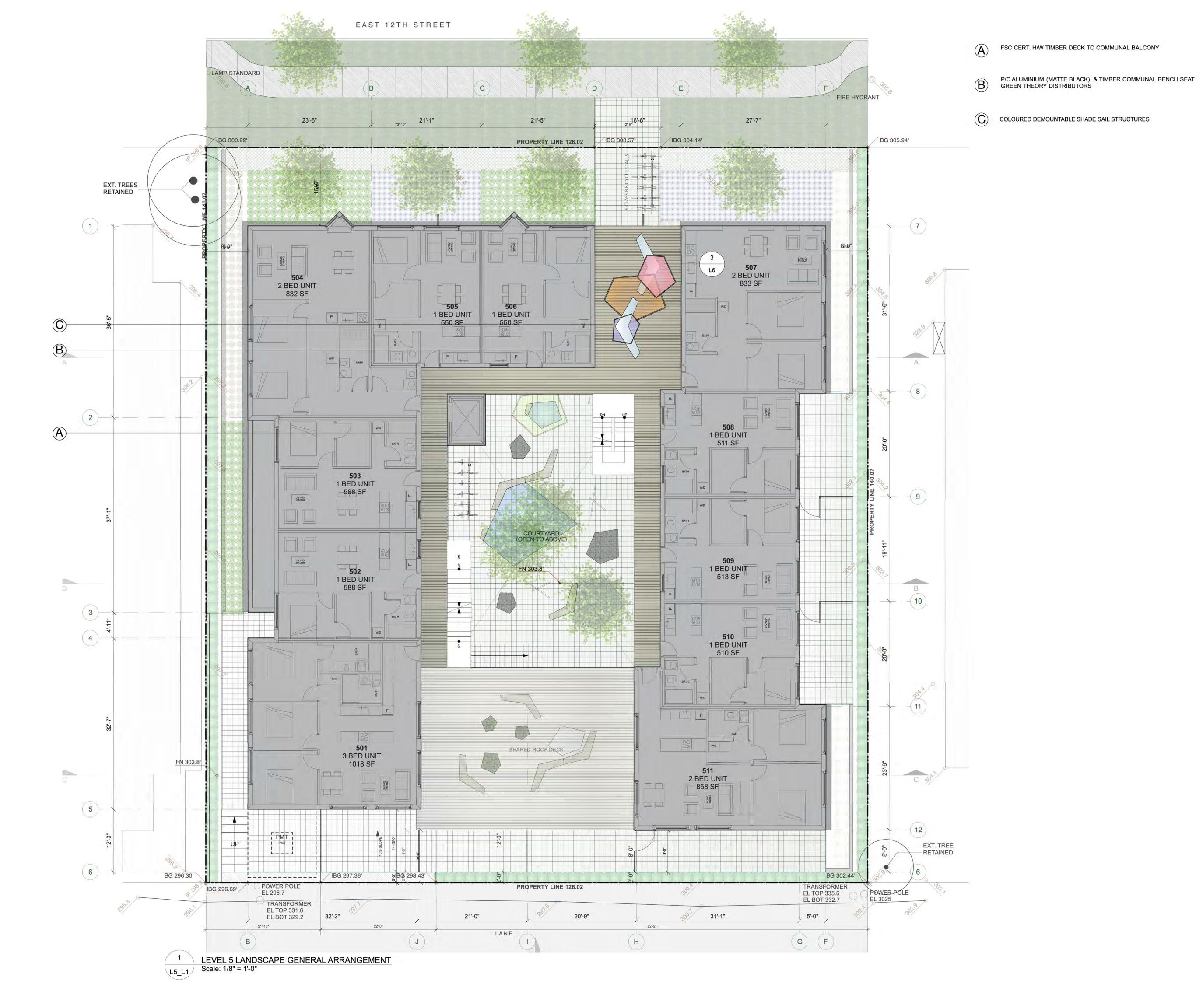
drawn

JP

checked

reference

L3_L1



201 - 318 Homer Street, Vancouver British Columbia Canada

V6B 2V2

t: 778 386 4414 e: studio@weareconsidered.com w: www.weareconsidered.com

general notes

This drawing is an instrument of service, remains the property considered design inc and may not be reproduced without the permission of considered design inc.

All information shown on this drawing is for use in this specific project and shall not be used without written consent of considered design inc.

DO NOT SCALE FROM THIS DRAWING

All dimensions are to be verified by the contractor, use figured dimensions only. Any discrepancies shall be brought to the attention of the Landscape Architect prior to the commencement of work on site.

THIS DRAWING SHALL NOT BE USED FOR CONSTRUCTION PURPOSES UNTIL ISSUED FOR IFC

date

REZONING/ DE APPLICATION 13.06.2017

project

127 EAST 12th AVENUE


LOT E PLAN 6880 BLOCK 85 DISTRICT LOT 549 NEW WESTMINSTER DISTRICT PLAN 750

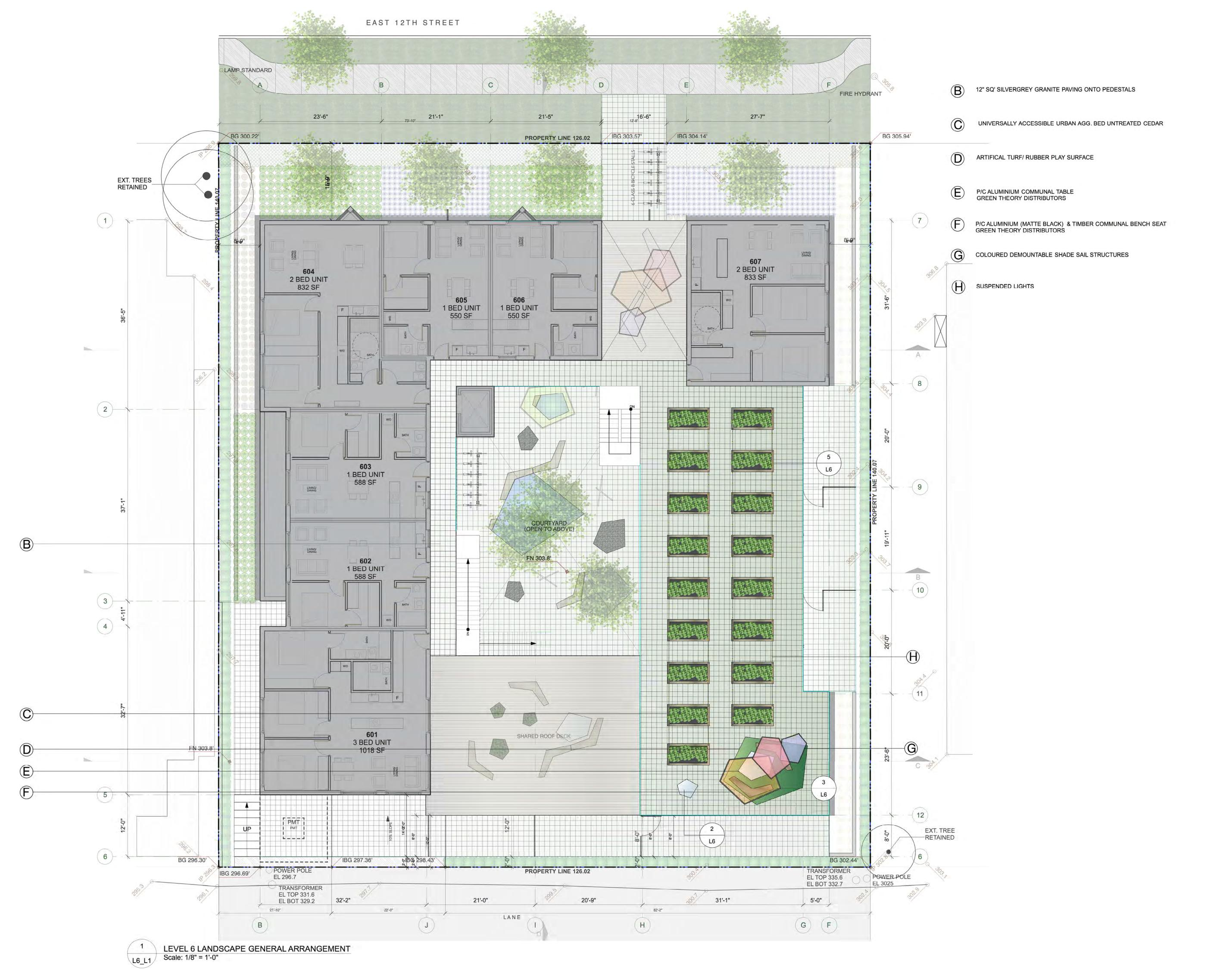
LEVEL 5 LANDSCAPE GENERAL ARRANGEMENT

AS SHOWN

checked

L5_L1





201 - 318 Homer Street, Vancouver British Columbia Canada V6B 2V2

t: 778 386 4414
e: studio@weareconsidered.com
w: www.weareconsidered.com

general notes

This drawing is an instrument of service, remains the property considered design inc and may not be reproduced without the permission of considered design inc.

All information shown on this drawing is for use in this specific project and shall not be used without written consent of considered design inc.

DO NOT SCALE FROM THIS DRAWING

All dimensions are to be verified by the contractor, use figured dimensions only. Any discrepancies shall be brought to the attention of the Landscape Architect prior to the commencement of work on site.

THIS DRAWING SHALL NOT BE USED FOR CONSTRUCTION PURPOSES UNTIL ISSUED FOR IFC

ue

REZONING/ DE APPLICATION

revision

date

date

13.06.2017

pr

127 EAST 12th AVENUE

lega

LOT E PLAN 6880 BLOCK 85 DISTRICT LOT 549 NEW WESTMINSTER DISTRICT PLAN 750

draw

LEVEL 6 LANDSCAPE GENERAL ARRANGEMENT

scale AS SHOWN

drawn

checked

L6_L1